NOTICE!!

These documents have been scanned! Do not place un-scanned documents beneath this notice! Do not remove this notice from this file!

> GPO Jacket No. 560-102 Print Order 61540 Rise Business Services, LLC Job=AZ15 7/1/2019



Box Number = AZ15136



Claim Begin-End: AMC355354-AMC355354

1 Initial Receipt



CLAIM INDEX

DATE PREPARED: May 30, 2001

LEAD AMC NUMBER: <u>AMC 355354</u>

THRU

ENDING AMC NUMBER: AMC 355354

AMC *CLOSURE CLAIM LOCATORS OF
NUMBER DECISION NAME RECORD
AMC 355354 CAT CLAW #4 BROWN KELLY R

KINZENBAW DAVID R

*FOR BLM PURPOSES ONLY

United States Department of the Interior Bureau of Land Management

Bureau of Land Management BUSINESS & SUPPORT SVCS DIV 222 N CENTRAL AVE PHOENIX, AZ 85004 -2203 Phone: (602) 417-9200 Receipt
No: 282000

Transaction #: 297713

Date of Transaction: 03/29/2001

CUSTOMER: DAVID R KINZENBAW 4001 W DAHLIA

4001 W DAHLIA PHOENIX,AZ 85029 ENTERED INTO COMPUTER

| LINE# | QTY | COMMODITY / SUBJECT / ACTION / PRODUCT | REMARKS | UNIT PRICE | TOTAL |
|-------|-----|--|---------|---------------|----------|
| 1 | 2 | IAC PRODUCTS / COPIES / CASEFILE/DOCUMENT COPIES / COPIES (B/W UP TO 11X17)-\$.13/P | | \$0.13 | \$0.26 |
| 2 | 1 | LOCATABLE MINERALS / MINING CLAIMS-EARNED AND ADJUDICATED / CERT OF LOCATION SVC CHG \$10 (1930) | | - n/a - | \$10.00 |
| 3 | 1 | LOCATABLE MINERALS / MINING CLAIMS-EARNED AND ADJUDICATED / LOCATION FEE \$25 (1993) | | - n/a - | \$25.00 |
| 4 | 1 | LOCATABLE MINERALS / MINING CLAIMS-EARNED AND ADJUDICATED / MAINTENANCE FEE \$100 (1993) | | - n/a - | \$100.00 |
| | | 7 | T | OTAL: | \$135.26 |

| | | PAYMENT INFORMATI | |
|---|---------------|---|----------------------|
| 1 | AMOUNT: | \$135.26 | POSTMARKED: N/A |
| | TYPE: | CREDIT CARD | RECEIVED: 03/29/2001 |
| | NAME: | KINZENBAW, DAVID R 4001 W DAHLIA PHOENIX AZ 85029 | |
| | CARD NO: | XXXXXXXXXXXX7175 | AUTH CODE: 078187 |
| | NAME ON CARD: | KINZENBAW/DAVID R | |
| | EXPIRES: | 03/31/2003 | |
| | SIGNATURE: | | |

REMARKS

| CASE SERIAL NUMBER INFORMATION | | | | | |
|--------------------------------|-------|-------------|--|--|--|
| TRNS# | LINE# | CASES | | | |
| 297713 | 2 | AMC00355354 | | | |
| 297713 | 3 | AMC00355354 | | | |
| 297713 | 4 | AMC00355354 | | | |

This receipt was generated by the automated BLM Collections and Billings System and is a paper representation of a portion of the official electronic record contained therein.

NOTICE!!

Do not place un-scanned documents beneath this notice!

These documents have been scanned!

Do not remove this notice from this file!

GPO Jacket No. 560-102
Print Order 61540
Rise Business Services, LLC
Job=AZ15 7/1/2019



Box Number= AZ15136



Claim Begin-End: AMC355354-AMC355354

2 Correspondence



NO DOCUMENTS FOUND

NO DOCUMENTS FOUND NO DOCUMENTS FOUND

NOTICE!!

These documents have been scanned!

Do not place un-scanned documents beneath this notice!

Do not remove this notice from this file!

GPO Jacket No. 560-102
Print Order 61540
Rise Business Services, LLC
Job=AZ15 7/1/2019



Box Number = AZ15136



Claim Begin-End: AMC355354-AMC355354

3 Transfers

United States Department of the Interior Bureau of Land Management

BUSINESS & SUPPORT SVCS DIV 222 N CENTRAL AVE PHOENIX, AZ 85004 -2203 Phone: (602) 417-9200

| | Receipt |
|-----|---------|
| No: | 1101592 |

TOTAL:

\$70.00

| Transaction #: 1140108 | AMC 356328 |
|--|----------------------|
| Date of Transaction: 06/28/2005 | AMC 355354 |
| CUSTOMER: BEVERLY BROWN 10502 CHERRY TREE LN SUN CITY,AZ 85373 | AMC 266964 268020 |
| | 277 387 |

| LINE# | QTY | DESCRIPTION | REMARKS | UNIT PRICE | TOTAL |
|-------|------|---|---------|---------------|-------|
| 1 | 1.00 | LOCATABLE MINERALS / MINING CLAIMS-NOT NEW-UNADJUD,ONE AUTH NO. ONLY / MINING CLAIM MONEY RECEIVED (455) CASES: AMC356330/\$70.00 | TRF/12 | - n/a - | 70.00 |

| | | PAYMENT INFORMATIO | N |
|---|-----------|----------------------|----------------------|
| 1 | AMOUNT: | \$70.00 | POSTMARKED: N/A |
| | TYPE: | CHECK | RECEIVED: 06/28/2005 |
| | CHECK NO: | 3440 | |
| | NAME: | BROWN, BEVERLY | |
| | | 10502 CHERRY TREE LN | |
| | | SUN CITY AZ 85373 | |

REMARKS

This receipt was generated by the automated BLM Collections and Billing System and is a paper representation of a portion of the official electronic record contained therein.

RE: Transfer of Mining Claims in Lieu of a Will

Dear Bureau of Land Management,

On June 14, 2004, my husband Kelly R. Brown died without any will or probate from the court. I, Beverly M. Brown, resident of Arizona and wife of Kelly R. Brown, declare that I am the sole heir to his estate.

Attached please find a copy of Kelly R. Brown's death certificate.

I am requesting that the BLM remove his name from the mining claims listed below and that I be listed as the new claimant. I am enclosing \$10.00 (\$5.00 per claim) as per your instructions August 17, 2004.

| Serial Number | Mining Claim Name | County | Amt Paid |
|------------------------|--------------------------|--|----------------------------------|
| AMC356330 AMC355354 | CATCLAW #7 CATCLAW #4 | Maricopa Maricopa Total Check Amount | \$ 5.00 \$ 5.00 \$ \$10.00 |

The new claimant of the above listed claims will be:

Beverly M. Brown 10502 Cherry Tree Lane Sun City, AZ 85373

Should you have any questions or need further information, I can be reached at 623-972-0057. Thank you for your assistance in this matter.

| Beverly M. Brown | . Brown | w | PHOENIX. A | 2005 JUN 28 | B.L.M. AZ STA |
|-------------------------|---------|--|------------|---------------|---------------|
| Date this 28 day of) W | ne | | RIZONA | D 2: | TE OFFICE |
| STATE OF ARIZONA | } } | This instrument was acknowledged before me | | 35 | 6 |
| County of Marcopa | • | His 28 day of June | <u></u> | , 20 <u>6</u> | - |
| | | 1 | | | |

ENTERED INTO COMPUTER

My commission will expire Aug 19, 200 (
GLORIA L. PARRISH
Notary Public - Arizona
Maricopa County
My Commission Expires
August 19, 2006

(2)

RE: Transfer of Mining Claims in Lieu of a Will

Dear Bureau of Land Management,

On June 14, 2004, my husband Kelly R. Brown died without any will or probate from the court. I, Beverly M. Brown, resident of Arizona and wife of Kelly R. Brown, declare that I am the sole heir to his estate.

Attached please find a copy of Kelly R. Brown's death certificate.

I am requesting that the BLM remove his name from the mining claims listed below and that I be listed as the new claimant. I am enclosing \$50.00 (\$5.00 per claim) as per your instructions August 17, 2004.

| Serial Number | Mining Claim Name | <u>County</u> | Amt Paid |
|--|---|--|--|
| AMC266964 AMC266965 AMC266966 AMC268020 AMC268021 AMC268022 AMC277387 AMC277388 | DONKEY #1 DONKEY #2 DONKEY #3 DONKEY #4 DONKEY #5 DONKEY #6 DONKEY #7 DONKEY #8 | Yavapai Yavapai Yavapai Yavapai Yavapai Yavapai Yavapai Yavapai | \$ 5.00 \$ 5.00 \$ 5.00 \$ 5.00 \$ 5.00 \$ 5.00 \$ 5.00 \$ 5.00 |
| AMC356328 AMC356329 | BUZZARD #1 BUZZARD #2 | Yavapai Yavapai Yavapai Total Check Amount | \$ 5.00 \$ 5.00 |

The new claimant of the above listed claims will be:

Beverly M. Brown 10502 Cherry Tree Lane Sun City, AZ 85373

Should you have any questions or need further information, I can be reached at 623-972-0057. Thank you for your assistance in this matter.

| Beverly M. Brown Blully M. Brown | PHOENIX. | 2005 JUN 28 | 3.L.M. AZ ST |
|---|----------|-----------------|----------------|
| Date this 28 day of June, 2005 | ARIZONA | ט | IVED MATE 0 |
| STATE OF ARIZONA } This instrument was acknowledged before me } | NA | 2: 35 | OFFICE |
| county of MCLV iCopa this 28 day of Line | | , 20 <u>0</u> , | _ |
| HONT PHONE COUNTY | مر | Notary | Public |
| My commission will expire Aug 19, 20 | υŲ | | |
| ENTERED INTO COMPUTER | · | | |

10/25/05 aB

STATE OF ARIZONA

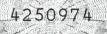
ORIGINAL STATE OF ARIZONA DEATH NO. STATE DEPARTMENT OF HEALTH SERVICES - OFFICE OF VITAL RECORDS COPY D-182004 - 020069 CERTIFICATE OF DEATH DATE OF MONTH 1 YEAR A. FIRST NAME OF DECEASED BROWN MALE JUNE 14, 2004 R KELLY WAS DECENDENT OF HISPANIC ORIGIN (SPECIFY YES OR NO) IF YES, INDICATE MEXICAN, SPANISH, PUERTO RICAN. | WAS DECEASED EVER IN U.S. ARMED FORCES? RACE (e.g., white, black, American Indian, (specify tribe) etc.) SPECIFY CUBAN, ETC. WHITE В. (IF RESIDENCE, GIVE STREET ADDRESS) B. TOWN OR CITY PLACE OF A COUNTY INSTITUTION SUN HEALTH CARE CENTER MARICOPA SUN CITY MARRIED, NEVER MARRIED, WIDOWED, DIVORCED (SPECIFY) (IF WIFE, GIVE MAIDEN NAME) DATE OF MONTH DAY AGE (YEARS LAST BIRTHDAY) IF UNDER 1 YEAR MOS. DAYS IF UNDER 1 DAY HRS. MIN. BIRTH 9. BEVERLY HYLTON MARRIED APRIL 7 1934 70 10. USUAL OCCUPATION (Give kind of work done most of working life, even if retired) CITIZEN OF WHAT (If not in USA, name country) STATE AND SOCIAL SECURITY NO 13243-46-0530 JONESVILLE, NORTH CAROLINA CLERGY MINISTRY U.S.A. D. ZIP CODE HOW LONG IN ARIZONA? C. TOWN OR CITY EDUCATION HIGHEST GRADE COMPLETED A STATE RESIDENCE SUN CITY 16 YEARS MARICOPA 85373 ARIZONA INSIDE CITY LIMITS? (SPECIFY Yes or No) ON RESERVATIONS ELEMENTARY SECONDARY LANE PREVIOUS STATE COLLEGI STREET ADDRESS OF R.F.D. 10502 WEST CHERRY TREE CALIFORNIA 9 YES NO 15E A. FIRST MOTHER'S MAIDEN A. FIRST B. MIDDLE C LAST FATHER'S CHEEKS BEDFORD BROWN WAVERLY BEVERLY BROWN Fruit Touriste STREET NO CITY AND STATE INFORMANT'S SIGNATURE RELATIONSHIP TO DECEASED WIFE 10502 WEST CHERRY TREE LANE SUN CITY, AZ. 85373 EMBALMER'S SIGNATURE CEMETERY OR CREMATORY - NAME/LOCATION BURIAL, CREMATION, REMOVAL, OTHER (Specify) 27A NOT EMBALMED 6/17/2004 26. CREMATION SUNLAND CREMATORY, SUN CITY, AZ. FUNERAL DIRECTOR or person acting as such (SIGNATURE) STREET ADDRESS FUNERAL HOME 1107 SUNLAND MORTUARY 15826 DEL WEBB BLVD., SUN CITY, AZ. 85351 TO THE BEST OF MY KNOWLEDGE, DEATH OCCUBBED AT THE TIME, DATE AND PLACE AND DUE TO THE CAUSE(S) STATED. ON THE BASIS OF EXAMINATION AND/OR INVESTIGATION, IN MY OPINION DEATH OCCURRED AT THE TIME, DATE AND PLACE DUE TO THE CAUSE(S) AND MANNER STATED. 30. SIGNATURE AND TITLE To be completed to rEDICAL EXAMINI OR TRIBAL LAW ENFORCEMENT AUTHORITY ONLY DATE SIGNED (Mo . Day, Year) HOUR OF DEATH DATE SIGNED (Mo. Day Year) HOUR OF DEATH 2004 JUNE 15 32. NAME OF ATTENDING PHYSICIAN OF OTHER THAN CERTIFIER (Type or print) PRONOUNCED DEAD (Mo Day, Year) DR. ARLENE CONTE MD. 33. NAME AND ADDRESS OF CERTIFIER PHYSICIAN MEDICAL EXAMINER OR TRIBAL LAW ENFORCEMENT AUTHOR \$5351 AUTHORIZED FOR CREMATION TYPE PIPE I VERA MD. 10401 W. THUNDER BIRD BLVD., SUN CITY, AZ. (SPECIFY) XXes [IN0] REG. DISTRICT Duty 45 0 70 PPROXIMATE B. DUE TO OR AS A CONSEQUENCE OF ONSET C. DUE TO OR AS A CONSEQUENCE OF WAS CASE REFERRED TO MEDICAL EXAMINER AUTOPSY (Specify Yes or No) PART II. Other significant conditions contributing to death but not resulting in the underlying cause given in Part 49. 50. MANNER OF DEATH INJURY AT WORK? DESCRIBE HOW INJURY OCCURRED NATURAL HOMICIDE ACCIDENT PENDING INVESTIGATION STREET ADDRESS CITY OR TOWN WHERE LOCATED? SUICIDE UNDETER SUPPLEMENTARY ENTRIES

CERTIFIED COPY OF VITAL RECORDS

STATE OF ARIZONA COUNTY OF MARICOPA

This is a true and exact reproduction of the document officially registered and placed on file in the VITAL RECORDS SECTION, DEPARTMENT OF HEALTH SERVICES, PHOENIX, ARIZONA issued under the authority of A.R.S. 36-341, and by direction of:

June 28, 2004



VS-2 (Rev. 1-89)

This copy not valid unless prepared on engraved border displaying county seal in color and raised seal of issuing agency.

NOTICE!!

These documents have been scanned!

Do not place un-scanned documents beneath this notice!

Do not remove this notice from this file!

GPO Jacket No. 560-102
Print Order 61540
Rise Business Services, LLC
Job=AZ15 7/1/2019



Box Number= AZ15136



Claim Begin-End: AMC355354-AMC355354

4 Annual Filings



353844 353269 277387 356328 359046 363920 354046 358408 355276 362141 266964 355354 351675 268020 355375

| MAINTENANCE FEE PAYMENT | | | - | 273 |
|--|---------------|-----|---------|----------|
| Claimant Name: Beverly Brown David Kinzenbau | | PHO | 2018 | 3 |
| Address: 10502 Cherry Tree LN. | BLM | Ĕ | AUG | ARI |
| City: Sun City State: AZZip: 85373 | Date Stamp | ~ | 2 | ST/S |
| Telephone: C. 623-512-6895 Dave 623-680-2999 | Samp | AR. | _ | ATE |
| E-mail address: | | | D | 90 |
| Signature: | | NA | رت ث | <u> </u> |
| ☐ Check here if this is a change of address. | | , | | in |

| | LINE NO. | AMC NUMBER | CLAIM/SITE NAME | COUNTY RECORDER DATA (If available) | TWP | RNG | SEC |
|-----|-------------|---------------|-----------------|--|-----|-----|-----|
| T | 1 | 353844 | RedRooster | Maricopa | 7 N | 3w | 21 |
| | 2 | 354046 | Catclaw#1 | Maricopa | 7N | 3W | 13 |
| Γ. | 3 | 354047 | Catclaw#2 | Maricopa | 7N. | 3 W | 13 |
| _ | 4 | 355277 | Catelaw#3 | Maricopa | TN | 3W | 24 |
| _ : | 5 | 355354 | Catclaw#4 | Marilopa | 7N | 3W | 13 |
| 5 | 6 | 355375 | Catclaw#5 | Mari Copa | TN | 3W | 24 |
| L. | 7 | 355376 | Catclaw # 6 | Mari Copa | TN | 30 | 24 |
| - | | | Cat Claw #7 | Mari Copa | 7N | 3W | 24 |
| Γ | 9 | 358409 | HaveliNa#1 | Maricopa | 71 | 3W | 22 |
| | 10 | 358 408 | Have/iNa#2 | Marilopa | 7N | 3W. | 22 |

List additional claims on Form MCF114.

Bureau of Land Management Arizona State Office www.blm.gov/az/ No. of Claims*: 32 x \$155 = 49160

Check No: Init. 7672

Receipt No.: 4240647

* \$155 per lode mining claim, mill site, or tunnel site; and \$155 for each 20 acres or portion thereof for each placer mining claim.

Form: MCF112 Revised July 2014

This form is available from the Arizona Geological Survey and may be reproduced.

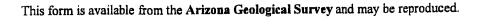
For BLM Use Only

AUG 2 / 2018

SUPPLEMENTAL ATTACHMENT May be used with the following forms for listing BLM additional mining claims: Date Check One. Stamp Affidavit of Performance of Annual Work Maintenance Fee Payment H Notice of Intent to Hold Mining Claims Notice of Non-Liability for Labor and Materials Furnished Quit claim Deed ET RNE COUNTY RECORDER **AMC** SEC CLAIM/SITE NAME LINE DATA (If available) NUMBER NO.

Form MCF114 Revised July 2014

り



| | SUPPL | EMENTAL AT | TACHMENT | | | | | |
|---|--------------------------------|---|-----------------------|-------------|----------------------|-----|------------------|--------------------------|
| | addition Check (Affi Ma No No | al mining clair One. idavit of Perfor intenance Fee tice of Intent to | rmance of Annual Work | s Furnished | BLM Date Stamp | | PHOENIX, ARIZONA | PECEIVED A Z STATE OFFIC |
| | LINE NO. | AMC NUMBER | CLAIM/SITE NAME | COUNTY RECO | ORDER ole) | TWP | RNG | SEC |
| | 30 | 355276 | BrassRing | Mari | Copa | 7N | 3W | 21 |
| - | 31 | | Catclaw #8 | Mari | Copa | 7N | 3W | 13 |
| | 32 | 363921 | Catclaw#9 | Mari | Copa | 7N | 3W | 13 |
| | | | | | | | | |
| | | | | | | | | |
| | | | | | | | - | |
| | | | | | | | | |
| | | | | | | | | |
| | | | | | | | | |
| | | | | | | | | |
| | | | | | | | | |
| | | | | | | | | |
| | | | 1 | | | | | |
| | | | | | | | | |
| | | | , | | | | | |
| | | | | | | | | |
| | | | | | | | | |
| | | | | | | | | |

Form MCF114 Revised July 2014

United States Department of the Interior Bureau of Land Management

DIV OF LANDS, MINRLS & ENERGY ONE N CENTRAL AVE PHOENIX, AZ 85004 -4427

Phone: 602-417-9200

Receipt

No:

4240647

Transaction #: 4356056
Date of Transaction: 08/21/2018

CUSTOMER:

BEVERLY BROWN
10502 W CHERRY TREE LN
SUN CITY,AZ 85373-1024 US

| LINE # | QTY | DESCRIPTION | REMARKS | UNIT PRICE | TOTAL |
|-----------|------|---|------------------|---------------|----------|
| 1 | 1.00 | LOCATABLE MINERALS / MINING CLAIMS-NOT NEW- UNADJUD,ONE AUTH NO. ONLY / MINING CLAIM MONEY RECEIVED CASES: AMC353844/\$4960.00 | 2019 MAINT/32 | - n/a - | 4960.00 |
| | | | TOTAL | : \$4 | 1,960.00 |

| | PAYMENT INFORMATION | | | | | |
|-----------|--|---|----------------------|--|--|--|
| NOTE: Ite | OTE: Items will appear on credit card statement as "Bureau of Land Mgmt CO". | | | | | |
| 1 | AMOUNT: | 2480.00 | POSTMARKED: N/A | | | |
| | TYPE: | CASH | RECEIVED: 08/21/2018 | | | |
| | | DAVID, KINZENBAW 10502 W CHERRY TREE LN SUN CITY AZ 85373-1024 US | | | | |
| 2 | AMOUNT: | 2480.00 | POSTMARKED: N/A | | | |
| | TYPE: | CREDIT CARD | RECEIVED: 08/21/2018 | | | |
| | NAME: | BROWN, BEVERLY 10502 W CHERRY TREE LN SUN CITY AZ 85373-1024 US | | | | |
| | CARD NO: | XXXXXXXXXXXX3407 | AUTH CODE: 01664C | | | |
| | NAME ON CARD: | BEVERLY M BROWN | | | | |
| | SIGNATURE: | | | | | |

| REMARKS |
|---------|
| |

This receipt was generated by the automated BLM Collections and Billing System and is a paper representation of a portion of the official electronic record contained therein.

United States Department of the Interior Bureau of Land Management

DIV OF LANDS, MINRLS & ENERGY ONE N CENTRAL AVE PHOENIX, AZ 85004 -4427

Phone: 602-417-9200

Receipt

No:

4240647

| saction #: 4356056 of Transaction: 08/21/2018 | | |
|--|-----------|--|
| | CUSTOMER: | |
| BEVERLY BROWN 10502 W CHERRY TREE LN SUN CITY,AZ 85373-1024 US | | |

| LINE # | QTY | DESCRIPTION | REMARKS | UNIT PRICE | TOTAL |
|-----------|------|-------------|------------------|---------------|----------|
| 1 | 1.00 | | 2019 MAINT/32 | - n/a - | 4960.00 |
| | | | TOTAL | : \$4 | 1,960.00 |

| | | PAYMENT INFORMATION | | | | | |
|-----------|--|---|----------------------|--|--|--|--|
| NOTE: Ite | OTE: Items will appear on credit card statement as "Bureau of Land Mgmt CO". | | | | | | |
| 1 | AMOUNT: | 2480.00 | POSTMARKED: N/A | | | | |
| 9 | TYPE: | CASH | RECEIVED: 08/21/2018 | | | | |
| | NAME: | DAVID, KINZENBAW 10502 W CHERRY TREE LN SUN CITY AZ 85373-1024 US | | | | | |
| 2 | AMOUNT: | 2480.00 | POSTMARKED: N/A | | | | |
| | TYPE: | CREDIT CARD | RECEIVED: 08/21/2018 | | | | |
| | | BROWN, BEVERLY 10502 W CHERRY TREE LN SUN CITY AZ 85373-1024 US | | | | | |
| | CARD NO: | XXXXXXXXXXXX3407 | AUTH CODE: 01664C | | | | |
| | NAME ON CARD: | BEVERLY M BROWN | | | | | |
| | SIGNATURE: | Bully Brown | | | | | |

| _/ |
|---------|
| REMARKS |
| |
| |
| |

This receipt was generated by the automated BLM Collections and Billing System and is a paper representation of a portion of the official electronic record contained therein.

353844 353269 277387 356328 354046 363920 356328 358408 355276 362141 266964 355354 351675 268020 355375

| MAINTENANCE FEE PAYMENT | | |
|---|-------------|-----------|
| Claimant Name: Bever lo Brown David Kinzenbau | | |
| Mariess. 10301 Cherry replay | 1 | 20 |
| City DUN CI FU State: A 77in Q 17992 | BLM Date | |
| Telephone: C. 623-512-6895 Dave 623-680-2999 | Stamp | 5 3 |
| E-mail address: | | ī - 1 |
| Signature: | | > 4 |
| ☐ Check here if this is a change of address. | | 5 |

| | | | | | , " | · 77 | 5 |
|-----|-------------|---------------|-----------------|---------------------|------|------|-----|
| | LINE NO. | AMC NUMBER | CLAIM/SITE NAME | COUNTY RECORDER | TWP | CNG | -) |
| _ | 1 | 353444 | Red Roaster | DATA (If available) | IVVP | RNG | SEC |
| 1 | 2 | | Catclaw#1 | The state of the | 7N | 3w | 21 |
| L | 3 | 354047 | Catclaw#2 | Maricopa | 71 | 3W | 13 |
| | 4 | 355 974 | Catclaw#3 | Maricopa | 7N. | 3W | 13 |
| | 5 | 355354 | Catclaw#4 | Maricopa | IN: | 3W | 24 |
| - | 6 | 355374 | Catclaw#5 | Marilopa | IN! | 3W | 13 |
| LI | 7 | 355376 | Catclaw#6 | Mari Copa | 71 | 3W | 24 |
| _ [| 8 | 356330 | Cat Claw # 7 | Mari Copa | IN : | 3W 2 | 24 |
| | 9 3 | 58409 | Havelina#1 | Mari Eopa | 7N 3 | iw a | 4 |
| | 10 3 | 58408 | Havelina# 2 | Maricopa - | 7N 3 | w 2 | 2 |
| | | 190 | Have INA # 2 | Marilopa - | IN 3 | W. 2 | 2 |

List additional claims on Form MCF114.

Sureau of Land Management Arizona State Office Www.blm.gov/az/ No. of Claims*: 32 x \$155 = 4960 Check No: CASULARD Init. PETZ

Receipt No.: 3937486

For BLM Use Only

Form: MCF112 Pevised July 2014

This form is available from the Arizona Geological Survey and may be reproduced.

AUG 1 6 2017

AAm

^{\$155} per lode mining claim, mill site, or tunnel site; and \$155 for each 20 acres or portion thereof for each placer mining claim.

SUPPLEMENTAL ATTACHMENT

May be used with the following forms for listing additional mining claims:

Check One.

☐ Affidavit of Performance of Annual Work

Maintenance Fee Payment

Notice of Intent to Hold Mining Claims

Notice of Non-Liability for Labor and Materials Furnished

Quit claim Deed

| BLM | | | |
|-------|-----|----------|----------|
| Date | רו" | 79 | : |
| Stamp | 3 | \equiv | |
| | 177 | 225 | |
| | | (55) | . : :::7 |
| | | | |
| | 7. | C)1 | . :1 |

| | | 7 | | | 1 | | |
|---|-------------|---------------|---|-------------------------------------|------|------|---------------|
| | LINE NO. | AMC NUMBER | CLAIM/SITE NAME | COUNTY RECORDER DATA (If available) | TWP | RNG | SEC |
| 1 | 11 | 266964 | DonKey#1 | Vav. | 8N | 3W | 35 |
| | 12 | 265 | DONKey#2 | Vav. | 8 N | 3 W | 35 |
| | 13 | 26/2 966 | DONKeyst 3 | Vav. | 8N | 32 | 35 |
| | 14 | 268020 | DONKey#4 | yav. | 8N | 3W | 35 |
| | 15 | 268021 | DONKey#5 | yav. | 8N | 3W | 35 |
| | | | DON Key#6 | yay. | 3N | 3W | 35 |
| | | 277387 | DON Key#7 | yav. | 3N | 31/ | 35 |
| | 18 | 35,600 | Donkey #8 | yav. | BN | 3W | 35 |
| | 21 | 251048 | DONKey#9 | yav. | 3N | 3W | 35 |
| | 20 2 | 254049 | DONKey#10 | Yav. | 8N | 3W | 35 |
| | 20 3 | 36028 | Buzzardfil | yav. | 7N | 3W | 12 |
| | 13 2 | 2/214/ | Buzzard#2 Buzzard#3 | Yav. | 7N | 3W 1 | 12 |
| _ | 14: | 351/70 | Select # 1 | Yav | 7N | 3W | 12 |
| 5 | 2- 4 | 5101 | Select#2 | yav | 7N . | 34 | 10 |
| 1 | 263 | 51677 | Select#3 | Yav | 1 | 3W | 10 |
| - | 27/3 | 53 269 } | Local | Yav | TN | 3/ | 10 |
| | 83 | 63920 | 12/h:1/#/ | Ja V | | 3W 3 | 36 |
| 1 | 19 3 | 3913/ | old Milto | Jav | | 1 | 0 |
| L | | | MINITED TO | Vav. | 71 | 3W) | \mathcal{D} |

Form MCF114 Revised July 2014

SUPPLEMENTAL ATTACHMENT

May be used with the following forms for listing additional mining claims:
Check One.

Affidavit of Performance of Annual Work
Maintenance Fee Payment
Notice of Intent to Hold Mining Claims
Notice of Non-Liability for Labor and Materials Furnished
Quit claim Deed

| BLM Date Stamp | | | ח: ס: ח: יח: יח: |
|----------------------|--|--|------------------------------|
|----------------------|--|--|------------------------------|

| [| | T | | , | | 1 | (7) |
|---|----------|--------|-----------------|--|-----|------|-----|
| | NO. | NUMBER | CLAIM/SITE NAME | COUNTY RECORDER DATA (If available) | TWP | RNG | SEC |
| - | 30 | 355274 | Brass Rive | Maricopa Maricopa Maricopa Maricopa | 7N | 3W | 21 |
| - | 31 | 36392 | Catclaw #8 | Marinopa | TN | 31 | 13 |
| - | 32 | 363921 | Catclaw#9 | Maricon | 7N | 3W | 13 |
| . | | | | | 7 | | ') |
| | | | | | | | |
| | | | | | | | |
| | | | | | | | |
| | | | | | | | |
| | | | | | | 6 14 | |
| | | | | | | | |
| - | \dashv | | | | | | |
| - | - | | | | | | : |
| - | - | | | | | | |
| - | \dashv | | | | | | |
| _ | | | | | | | |
| | | | | | | | |
| , | | | | | | | |
| | | | | | | | |
| | | | | | | | |
| | \dashv | | | | | | |
| | | | | | | | |

Form MCF114 Revised July 2014

United States Department of the Interior Bureau of Land Management

Receipt

DIV OF LANDS, MINRLS & ENERGY ONE N CENTRAL AVE PHOENIX, AZ 85004 -4427 Phone: 602-417-9200

No:

3937486

Transaction #: 4047112

Date of Transaction: 08/15/2017

CUSTOMER:

BEVERLY BROWN

10502 W CHERRY TREE LN SUN CITY,AZ 85373-1024 US

| LINE # | QTY | DESCRIPTION | REMARKS | UNIT PRICE | TOTAL | | | |
|-----------|-------------------|-------------|------------------|---------------|---------|--|--|--|
| 1 | 1.00 | | 2018 MAINT/32 | - n/a - | 4960.00 | | | |
| | TOTAL: \$4,960.00 | | | | | | | |

| | PAYMENT INFORMATION | | | | | | | | | |
|---|---|---|-------------|------------|--|--|--|--|--|--|
| NOTE: It | NOTE: Items will appear on credit card statement as "Bureau of Land Mgmt CO". | | | | | | | | | |
| 1 | AMOUNT: | 2500.00 | POSTMARKED: | N/A | | | | | | |
| | TYPE: | RECEIVED: | 08/15/2017 | | | | | | | |
| NAME: BROWN, BEVERLY 10502 W CHERRY TREE LN SUN CITY AZ 85373-1024 US | | | | | | | | | | |
| 2 | AMOUNT: | 2460.00 | POSTMARKED: | N/A | | | | | | |
| | TYPE: | CREDIT CARD | RECEIVED: | 08/15/2017 | | | | | | |
| | NAME: | BROWN, BEVERLY 10502 W CHERRY TREE LN SUN CITY AZ 85373-1024 US | | | | | | | | |
| | | XXXXXXXXXXXX3407 | AUTH CODE: | 05139C | | | | | | |
| | NAME ON CARD: | BEVERLY M BROWN | | | | | | | | |
| | EXPIRES: | 03/2018 | | | | | | | | |
| | SIGNATURE: | | | | | | | | | |

| RF | $\mathbf{E}\mathbf{M}$ | AR | KS |
|-----|------------------------|--------|-------|
| 1/1 | JIVI . | (TT) | T > D |

266964 355276 268020 355354 277387 355375 351675 356328 353269 358408 353844 362141 354046 363920

177

| | | | <u> </u> | | 3 | _ |
|---|-------------|-------|--------------|------------|-------------------------|---|
| MAINTENANCE FEE PAYMENT Claimant Name: Bever In Brown David Kinzenbaum Address: 10502 Cherry Tree LN. | BLM Date | | OENIX, ARIZI | AUG 22 A I | RECEIVED AZ STATE OF | |
| City: Sq N City State: A 7 Zip: 85373 Telephone: C. 623-512-6895 Dave 623-680-2999 | Stamp | are . | ANO. | ر ان | FICE | |
| E-mail address: Signature: Perelly Brown Daw Rkun | | | | | | |

☐ Check here if this is a change of address.

| T. 1815 | 110 | | COUNTY RECORDER | T | | |
|---------|---------------|-----------------|---------------------|-----|-----|-----|
| NO. | AMC NUMBER | CLAIM/SITE NAME | DATA (If available) | TWP | RNG | SEC |
| 1 | 353844 | Red Roaster | Maricopa | 7N | 3w | 21 |
| 2 | 354046 | Catclaw#1 | Maricopa | TN | 3W | 13 |
| 3 | 354047 | Catclaw#2 | Maricopa | 7N. | 3W | 13 |
| 4 | 355277 | Catelaw#3 | Maricopa | TN | 3W | 24 |
| 5 | 355354 | Catclaw#4 | Marilopa | 7N | 3W | 13 |
| 6 | 355375 | Catclaw#5 | Mari Copa | 71 | 30 | 24 |
| 7 | 355376 | Catclaw # 6 | Mari Copa | 71 | 30 | 24 |
| 8 | 356330 | Catclaw#7 | Mari Copa | 7·N | 3W | 24 |
| 9 | 358409 | HaveliNa#1 | Maricopa | 71 | 3W | 22 |
| 10 | 358 408 | HaveliNa#2 | Marilopa | 71 | 3W. | 22 |

List additional claims on Form MCF114.

Bureau of Land Management Arizona State Office www.blm.gov/az/ No. of Claims*: 32 x \$155 = Check No: 2660 Chinit. Receipt No.: For BLM Use Only

* \$155 per lode mining claim, mill site, or tunnel site; and \$155 for each 20 acres or portion thereof for each placer mining claim.

Form: MCF112 Revised July 2014

SUPPLEMENTAL ATTACEMENT

May be used with the following forms for listing additional mining claims: Check One.

☐ Affidavit of Performance of Annual Work

Maintenance Fee Payment

Notice of Intent to Hold Mining Claims

☐ Notice of Non-Liability for Labor and Materials Furnished

Quit claim Deed

| PHOENIX, ARIZONA BLM Date Stamp | BLM AZ STATE OFFICE | |
|----------------------------------|---------------------|--|
|----------------------------------|---------------------|--|

| LINE NO. | AMC NUMBER | CLAIM/SITE NAME | COUNTY RECORDER DATA (If available) | TWP | RNG | SEC |
|-------------|---------------|-----------------|-------------------------------------|-----|-----|-----|
| 11_ | 266964 | Donkey#1 | Vav. | 8N | 3W | 35 |
| 12 | 265 965 | DONKey#2 | Vav. | 8N | 3 W | 35 |
| 13 | 266 966 | DONKeytt 3 | Vav. | 8N | 3W | 35 |
| 14 | 268020 | DONKey#4 | vav. | 8N | 3W | 35 |
| 15 | 268021 | DONKey#5 | Vav. | 8N | 3W | 35 |
| 16 | 268022 | DON Key #6 | Vav. | 8N | 3W | 35 |
| 17 | 277387 | | yav. | 8N. | 3W | 35 |
| 18 | 277388 | Dankey #8 | Vav. | 8N | 3W | 35 |
| 1 | | DONKey#9 | Vav. | 8N | 3W | 35 |
| | | DONKey#10 | Vav. | 8N | 34/ | 35 |
| | | Buzzardal | Val. | 7N | 32 | 12 |
| | | Bu22ard#2 | Vav. | JN. | 3W | 12 |
| l i | | Buzzard 3 | Vav | 71 | 3W | 12 |
| 24 | 351675 | Select # 1 | Vav | 7N. | 34 | 10 |
| 25 | 351676 | Sekct#2 | Vai | 7N | 3W | 10 |
| 26 | 351677 | Select#3 | Vav | 71 | 34 | 10 |
| | 353269 | | Vav | 8N | 3W | 36 |
| | 363922 | | Val | TN | 3w | 10 |
| 29 | 363923 | OldMilto | · Vav. | 7N | 3W | ID |

Form MCF114 Revised July 2014

SUPPLEMENTAL ATTACHMENT

May be used with the following forms for listing additional mining claims: Check One.

☐ Affidavit of Performance of Annual Work

Maintenance Fee Payment

☐ Notice of Intent to Hold Mining Claims

Notice of Non-Liability for Labor and Materials Furnished

Quit claim Deed

| BLM Date Stamp | PHOENIX; ARIZONA | 2016 AUG 22 A 10: 5 | RECEIVED BLM AZ STATE OFFICE | |
|----------------------|------------------|---------------------|---------------------------------|--|
|----------------------|------------------|---------------------|---------------------------------|--|

| LINE NO. | AMC NUMBER | CLAIM/SITE NAME | COUNTY RECORDER DATA (If available) | TWP | RNG | SEC |
|-------------|---------------|-----------------|--|----------|-----|----------|
| 30 | 355276 | BrassRing | Maricopa Maricopa Maricopa | 7N | 3W | 21 |
| 31 | 363920 | Catclaw #8 | Maricopa | 7N | 31 | 13 |
| 32 | 363921 | Catclaw#9 | Maricopa | 71 | 3W | 13 |
| | | | , | | | |
| | | | | | | |
| | | | | | | |
| | | | | | | |
| | | | ~ | | | · |
| | | | | | | |
| | | | | | | |
| | | | | | | |
| | · | | | | | |
| | | | | · | | |
| | | | | | | |
| | | | | | | |
| | | | | | | |
| | | | | | | |
| | | | | | | · |
| | | | | | | |
| | <u> </u> | | | <u> </u> | L_, | <u> </u> |

Form MCF114
Revised July 2014

United States Department of the Interior Bureau of Land Management

Receipt

DIV OF LANDS, MINRLS & ENERGY ONE N CENTRAL AVE PHOENIX, AZ 85004 -4427 Phone: 602-417-9200

No:

3636726

Transaction #: 3740593

Date of Transaction: 08/22/2016


CUSTOMER:

BEVERLY BROWN

10502 W CHERRY TREE LN SUN CITY,AZ 85373-1024 US

| LINE # | QTY | DESCRIPTION | REMARKS | UNIT PRICE | TOTAL |
|-----------|--------|----------------------------|------------------|---------------|---------|
| 1 | 1.00 | 1,011,200,01,200,01,200,01 | MAINT 2017/32 | - n/a - | 4960.00 |
| | TOTAL: | | | | |

| | PAYMENT INFORMATION | | | | | | | | |
|----------|---|---|-------------|------------|--|--|--|--|--|
| NOTE: It | NOTE: Items will appear on credit card statement as "Bureau of Land Mgmt CO". | | | | | | | | |
| 1 | AMOUNT: | 2480.00 | POSTMARKED: | N/A | | | | | |
| | TYPE: | CASH | RECEIVED: | 08/22/2016 | | | | | |
| | NAME: KINZENBAW, DAVID 13047 N 19TH ST PHOENIX AZ 85022 US | | | | | | | | |
| 2 | AMOUNT: | 2480.00 | POSTMARKED: | N/A | | | | | |
| | TYPE: | CREDIT CARD | RECEIVED: | 08/22/2016 | | | | | |
| | NAME: | BROWN, BEVERLY 10502 W CHERRY TREE LN SUN CITY AZ 85373-1024 US | | | | | | | |
| | CARD NO: | XXXXXXXXXXXX3407 | AUTH CODE: | 09305C | | | | | |
| | NAME ON CARD: | BEVERLY M BROWN | | | | | | | |
| | EXPIRES: | 03/2018 | | | | | | | |
| | SIGNATURE: | | | | | | | | |



This receipt was generated by the automated BLM Collections and Billing System and is a paper representation of a portion of the official electronic record contained therein.

363920 358408 359046 355276 266964 355354 362141 268020 355375 351675 277387 356328 353 269 354046 356328

MAINTENANCE FEE PAYMENT

Claimant Name: Beverly Brown/David Kinzenbaw Address: 10502 Cherry Tree LN City Sun City State: Azzip: 85373 Telephone: C. 603-512-6895 Dave C.

E-mail address: BEU Brown & Century Link. Com Signature:

☐ Check here if this is a change of address.

| BLM Date Stamp | PHOENIX, ARIZON | 8 A IO | RECEIVED SLM AZ STATE OFFIC |
|----------------------|-----------------|--------|--------------------------------|
| | | 22 | |

| | T | | | · | | |
|-----|---------------|-----------------|--|-----|-----|-----|
| NO. | AMC NUMBER | CLAIM/SITE NAME | COUNTY RECORDER DATA (If available) | TWP | RNG | SEC |
| 1 | 35.38 44 | Red Rooster | Maricopa | 7N | 3ω | 21 |
| 2 | 354046 | Cofclaw #1 | Marilopa | 7N | 3W | 13 |
| 3 | 354047 | Catclaw#2 | Marilopa | MY | 3W | 13 |
| 4 | 355277 | Catclaw#3 | Marilopa | 7N | 3W | 24 |
| 5 | | Catclaw# 4 | Mari Copa | 71 | 3W | 13 |
| 6 | | Catelaw#5 | Marilopa | TN | 310 | 24 |
| 7 | 356 376 | Catclaw #6 | Marilopa | TN | 3W | 24 |
| | | Catclaw #7 | Marienna | 7N | 30 | 24 |
| 9 | 358 409 | Havelina #1 | Marilopa | 71 | 3W | 22 |
| 10 | 358 408 | Havelina#2 | Mariloga | TN | 3ω | 22 |

List additional claims on Form MCF114.

Bureau of Land Management Arizona State Office www.blm.gov/az/ No. of Claims: 32 x \$/55= 4, 960

Check No: CC & COSh Init + 4M/

Receipt No.: 3369773

For BLM Use Only

Form: MCF112 Revised July 2009

This form is available from the Arizona Department of Mines and Mineral Resources and may be reproduced.

Ram

May be used with the following forms for listing additional mining claims: Check One. Affidavit of Performance of Annual Work Maintenance Fee Payment Notice of Intent to Hold Mining Claims Notice of Non-Liability for Labor and Materials Furnished LINE AMC NUMBER CLAIM/SITE NAME COUNTY RECORDER DATA (If available) LINE NO. AMC NUMBER CLAIM/SITE NAME COUNTY RECORDER DATA (If available) TWP RMS FEC BAN 3W 35 12 26696 Day Key # 1 AN 3W 35 13 26696 Day Key # 3 AN 3W 35

| | | | T | | · | N D | |
|--------|-------------|---------------|--|-------------------------------------|------------|--------------------|-----|
| | LINE NO. | AMC NUMBER | CLAIM/SITE NAME | COUNTY RECORDER DATA (If available) | TWP | 9 - 5 - | SEC |
| | 11 | 266964 | | Vav. | 8N | 3w | 35 |
| | 13 | 266965 | The state of the s | yav. | 8 N | 3W | 35 |
| | 14 | 268020 | - 00 10 1 TO 1 | yav. | 8N | 3W | 35 |
| | 1 '- | 268021 | 7 7 | yav. | 8N | 3w | 35 |
| | | 268022 | DONKey#5 DONKey#6 | yav. | 8N | 3W | 35 |
| | 1 | 277387 | DONKey#7 | yav. | 8N | 3w | 35 |
| | | 277388 | DONKey#8 | yav. | 8N | 3W | 35 |
| | 19 3 | 354048 | Dod Kouta | yav. | 8N | 3W | 35° |
| \int | 20 3 | 54049 | DON Key#10 | yav. | 8N | 3W | 35 |
| 1 | 22 3 | | Buzzard#1 | yav. | 7N | 3W | 12 |
| | | | Buzzard#2 Buzzard#3 | yav. | 7N | 3W | 12 |
| | 24 3 | 51675 | Select#1 | Yav. | 7N | 3W | 12 |
| ٥ | 25 3 | 51670 5 | Select#2 | yav. | 7N | 3w | 10 |
| é | 26 3 | 51677 | Select#3 | Vav. | 7N 7N | 3w | 10 |
| | | 53219 | Hog | Val. | 8N | 2 | |
| | | | 01d m:11#1 | yav. | -:/ | - | 36 |
| 0 | 100 | 3923 C | 10 mil#2 | yav. | I I | | 0 |
| | | | | • | | | |

Form MCF114 Revised June 2005

| ואאטפ | -EMENTAL AT | ITACH T | | | | | |
|---|---|-----------------------|-------------|----------------------|----------------|----------|----------|
| addition Check Af Mark Mark Mark Mark Mark Mark Mark Mark | nal mining clair One. ffidavit of Perfo aintenance Fee otice of Intent to | rmance of Annual Work | s Furnished | BLM Date Stamp | PHOENIX, ARIZO | 8 2 2 | RECEIVED |
| LINE NO. | AMC NUMBER | CLAIM/SITE NAME | COUNTY RECO | | Part . | | |
| 30 | 356276 | | Marie | lopa | 7N | 366 | 21 |
| 31 | 363920 | Coto law# 8 | Mari | Copa | 71 | 3W | 13 |
| 32 | 363921 | Catelow#9 | Mar | Copa | 7N | 3W | 13 |
| | | | | | | | |
| | | | | | | | |
| | | | | | | | |
| | | | | ! | | | |
| | | | | | | | |
| | | | | | | | |
| | | | | | | | . |
| | | | | | | i | |
| | | | | | | | |
| | | | | | | | |
| | | | | | | | |
| | | | | | | | |
| | | | | | | | |
| | | | | | | | |
| · • | | | | | | | |
| | | | | | | | |

Form MCF114 Revised June 2005

United States Department of the Interior Bureau of Land Management

Receipt

LANDS/RECREATION & PLANNING ONE N CENTRAL AVE PHOENIX, AZ 85004 -2203 Phone: 602-417-9200

No:

3369773

Transaction #: 3467931
Date of Transaction: 08/18/2015

CUSTOMER:

BEVERLY BROWN
10502 W CHERRY TREE LN
SUN CITY,AZ 85373-1024 US

| LINE # | QTY | DESCRIPTION | REMARKS | UNIT PRICE | TOTAL |
|-----------|------|-------------|------------------|---------------|---------|
| 1 | 1.00 | | MAINT 2016/32 | - n/a - | 4960.00 |
| | TOTA | | | | |

| | PAYMENT INFORMATION | | | | | | | |
|----------|---|---|---------------|------------|--|--|--|--|
| NOTE: It | NOTE: Items will appear on credit card statement as "Bureau of Land Mgmt CO". | | | | | | | |
| 1 | AMOUNT: | 2480.00 | POSTMARKED: | | | | | |
| | TYPE: | CASH | RECEIVED: | 08/18/2015 | | | | |
| | | BROWN, BEVERLY 10502 W CHERRY TREE LN SUN CITY AZ 85373-1024 US | | | | | | |
| 2 | AMOUNT: | 2480.00 | POSTMARKED: | | | | | |
| | TYPE: | CREDIT CARD | RECEIVED: | 08/18/2015 | | | | |
| | NAME: | BROWN, BEVERLY 10502 W CHERRY TREE LN SUN CITY AZ 85373-1024 US | | | | | | |
| | CARD NO: | XXXXXXXXXXXX3407 | AUTH CODE: | 05434C | | | | |
| | NAME ON CARD: | BEVERLY M BROWN | | | | | | |
| | EXPIRES: | 03/2018 | | | | | | |
| | SIGNATURE: | | districts the | | | | | |

| REMARKS | |
|---------|------|
| | Kam! |

| | AMC | 266964 |
|--------|--------|--------|
| | yes t | 268020 |
| 363920 | 355276 | 353844 |
| | 355354 | 277387 |
| | 355375 | 351675 |
| | 356328 | 353269 |
| | 358408 | 354046 |
| | 362141 | |

MAINTENANCE FEE PAYMENT

Claimant Name: Beverly Brown/David Kinzenbaw

Telephone: 1

E-mail address: bel Brown

Signature:

☐ Check here if this is a change of address.

| BLM Date Stamp | PHOENIX, ARIZONA | RECEIVED RECEIVED OFFICE |
|----------------------|------------------|--------------------------|

| LINE NO. | AMC NUMBER | CLAIM/SITE NAME | COUNTY RECORDER DATA (If available) | TWP | RNG | SEC |
|-------------|---------------|-----------------|--|-----|------|-----|
| 1 | 353844 | | | 74/ | - | - |
| 2 | 354046 | Cotolow #1 | Maricopa Maricopa | 70 | 3W | 21 |
| 3 | 334047 | Catclaw#2 | Marilopa | 71 | 3W | 13 |
| 4 | 355277 | Catclaw #3 | Marilopa | 71 | 3W | 24 |
| 5 | 355.354 | Catolaw# 4 | Mari Copa | 71/ | 2111 | 13 |
| 3 | 355,375 | Catelaw # 5 | Mari Copa | TN | 3W | 24 |
| 7 3 | 356 376 | Catclaw #6 | Marilopa | 71 | | 24 |
| 3 | 356.330 | Catclaw #7 | Marienna | 7N. | 300 | 24 |
| 0 3 | | Havelina#1 | Marilopa | 71 | 3w . | 22 |
| ر ن | 50 708 | Havelina#2 | Mariloga | TN. | 3w . | 22 |

List additional claims on Form MCF114.

Bureau of Land Management Arizona State Office www.blm.gov/az/

No. of Claims:

Check No

Receipt No .:

For BLM Use Only

Form: MCF112

This form is available from the Arizona Department of Mines and Mineral Resources and may be reproduced.

SUPPLEMENTAL ATTACH

May be used with the following forms for listing additional mining claims: Check One.

☐ Affidavit of Performance of Annual Work

Maintenance Fee Payment

Notice of Intent to Hold Mining Claims

Notice of Non-Liability for Labor and Materials Furnished

| | | | • |
|----------------------|---------------|--------------------|---------------------------|
| BLM Date Stamp | PHOENIX. ARIZ | 2014 AUG 19 A 1103 | RECEIVED M AZ STATE OF |
| | \simeq | •• | -11 |

| | | I - / | 7 | | 7 | <u> </u> |
|--------------|---------------|------------------|-------------------------------------|-----|------------|----------|
| LINE: NO. | AMC NUMBER | CLAIM/SITE NAME: | COUNTY RECORDER DATA (If available) | TWP | RNE | SEC |
| // | 266964 | DONKAY#/ | Vav. | 8N | 3w | 35 |
| 12 | 266965 | DON Kay #1 | yav. | 8 N | 3W | 35 |
| 13 | 266946 | DONKEY#3 | Yav. | 8N | 3W | 35 |
| | | DONKEX#4 | Vav. | 8N | 3w | 35 |
| 15 | 268021 | DONKey#5 | yav. | 8N | 3W | 35 |
| 16 | 26802 | DONKey#6 | yav. | 8N | 3w | 35 |
| 17 | 277387 | DONKey#7 | yas. | 811 | 3W | 35 |
| 18 | 217388 | DONKey#8 | yav. | 8N | 3W | 35 |
| 19 | 354048 | Dodkey#9 | yav. | 8N | 3W | 35 |
| 20 | 354049 | DON Key#10 | Vav. | 8N | 3W | 35 |
| 21 | 356328 | Buzzard#1 | Yav. | 7N | 3ω | 12 |
| | | Buzzard#2 | yav. | 7N | 3W | 12 |
| 23 | 362141 | Buzzard#3 | yav. | 7N | 3W | 12 |
| | | Select # 1 | yav. | 7N | 30 | 10 |
| 25 | 351676 | Select#2 | yav. | 7N | 3w | 10 |
| 26 | 351677 | Select#3 | vav. | 7N | 3W | 10 |
| 27 | 353219 | | yav. | 8N | 3w | 36 |
| 28 | 363922 | 01dm:11#1 | Yav. | 7N | 3W | 10 |
| 293 | 363923 | Old milta | yav. | 71 | 3ω | 10 |


Form MCF114 Revised June 2005

| May to addition the color of th | ne used with the conal mining class one. Affidavit of Performance Follotice of Intent | ormance of Annual Work | BLM Date Stamp | PHOENIX, ARIZON | 2014 AUG 19 A II: | RECEIVED LM AZ STATE OFF | |
|--|--|---------------------------------------|----------------------|-----------------|-------------------|-----------------------------|-------------|
| LINE | | CLAIM/SITE NAME | COUNTY RECO | ORDER ole) | TWP | S RNG | SEC |
| 30 | | | Maria | opa | 7N | 34 | 21 |
| 31 | | Catclaw#8 | Mari | Copa | 71 | 30 | 13 |
| 32 | 36392 | Catelow#9 | Mar | Copa | 7N | 3W | 13 |
| | | · · · · · · · · · · · · · · · · · · · | | | | | |
| | | | | | · . | | |
| · | | | | | | | |
| | | | | | | | |
| | | | | | | | |
| - | | | | | | | |
| · | | | | | | | · |
| | | | | | | | |
| | | | | | | | |
| | | | | | | | |
| | | | | | | | |
| | · | | | | | | |
| | | | | | | | |
| | | | | | | | |
| | | | | | | | |
| | | | · | | | 1 | |

Form MCF114 Revised June 2005

United States Department of the Interior Bureau of Land Management

LANDS/RECREATION & PLANNING ONE N CENTRAL AVE PHOENIX, AZ 85004 -2203 Phone: 602-417-9200



No:

3105837

Transaction #: 3197101

Date of Transaction: 08/19/2014

CUSTOMER:

BEVERLY BROWN

10502 W CHERRY TREE LN SUN CITY,AZ 85373-1024 US

| LINE # | QTY | DESCRIPTION | REMARKS | | TOTAL |
|-------------------|------|---|---------|---------|---------|
| 1 | 1.00 | LOCATABLE MINERALS / MINING CLAIMS- NOT NEW-UNADJUD,ONE AUTH NO. ONLY / MINING CLAIM MONEY RECEIVED 2015/32 CASES: AMC353844/\$4960.00 | | - n/a - | 4960.00 |
| TOTAL: \$4,960.00 | | | | | |

| | PAYMENT INFORMATION | | | | | | | |
|---------|---|---|-------------|------------|--|--|--|--|
| NOTE: I | NOTE: Items will appear on credit card statement as "Bureau of Land Mgmt CO". | | | | | | | |
| 1 | AMOUNT: | 2480.00 | POSTMARKED: | N/A | | | | |
| | TYPE: | TYPE: CASH | | 08/19/2014 | | | | |
| | NAME: | KINZENBAW, DAVID 10502 W CHERRY TREE LN SUN CITY AZ 85373-1024 US | | | | | | |
| 2 | AMOUNT: | 2480.00 | POSTMARKED: | N/A | | | | |
| | TYPE: | CREDIT CARD | RECEIVED: | 08/19/2014 | | | | |
| | , | BROWN, BEVERLY 10502 W CHERRY TREE LN SUN CITY AZ 85373-1024 US | | | | | | |
| | CARD NO: | XXXXXXXXXXXX3407 | AUTH CODE: | 08143B | | | | |
| | NAME ON CARD: | BEVERLY M BROWN | | | | | | |
| | EXPIRES: | 03/2016 | | | | | | |
| | SIGNATURE: | | | | | | | |

REMARKS

This receipt was generated by the automated BLM Collections and Billing System and is a paper representation of a portion of the official electronic record contained therein.

Leadfile#5 For B. Brown

362/41

Claimant Name: Beverly Brown/ David Kinzenbaw

Address: 10502 Cherry Tree LN

City: Sun City: State: Azzip: 85373

Telephone: C. 613-512-6895 Dave C.

E-mail address: bev Brown Olentury Link. Com

Signature: Develly Brown David Kinzenbaw

Check here if this is a change of address.

| LINE NO. | AMC NUMBER | CLAIM/SITE NAME | COUNTY RECORDER | TWP | DNO | 050 |
|-------------|---------------|-----------------|---------------------|---------|-----|-----|
| | | | DATA (If available) | TVVP | RNG | SEC |
| 1 - | 353844 | Red Rooster | Maricopa | 7N | 300 | 21 |
| 2 | 354046 | Cofclaw # 1 | Marilopa | 7N | 3W | |
| 3 - | 354047 | Catclaw#2 | Marilopa | 1 | 3W | |
| 4 | 355277 | Catclaw#3 | Marilopa | 71 | 3W | 24 |
| 5 - | 355354 | Catclaw# 4 | Mari Copa | | 3W | |
| 6 | 355375 | Catclaw#5 | Marilopa | 1 ° 7 | 3W | |
| 7 | 356 376 | Catclaw #6 | Marilopa | 71 | 311 | |
| | | Catclaw #7 | Mariespa | 7N | 301 | |
| 9 | 358 409 | Havelina #1 | Marilopa | | 3W | |
| 10 ~ [| 358 408 | Havelina#2 | Mariloga | ا، مسسا | | 22 |

List additional claims on Form MCF114.

Bureau of Land Management Arizona State Office www.blm.gov/az/ No. of Claims: 32 x \$140 = 4.480 Check No: 0.600 Init.

Receipt No.: 284838

For BLM Use Only

Form: MCF112 Revised July 2009

This form is available from the **Arizona Department of Mines and Mineral Resources** and may be reproduced.

ENTERED INTO COMPUTER AUG 1 3 2013

May be used with the following forms for listing additional mining claims: Check One.

Affidavit of Performance of Annual Work

Maintenance Fee Payment

☐ Notice of Intent to Hold Mining Claims

Notice of Non-Liability for Labor and Materials Furnished

| BLM Date Stamp | PHOENIX, ARIZO | 7013 AUS -6 AI | BTM VS ZWIED |
|----------------------|----------------|----------------|--------------|
|----------------------|----------------|----------------|--------------|

| The second | | | | | The same | |
|-------------|---------------|-----------------|--|-----|-----------|-----|
| LINE NO. | AMC NUMBER | CLAIM/SITE NAME | COUNTY RECORDER DATA (If available) | TWP | RNG | SEC |
| _ // | 266964 | DONKAY#1 | Vav. | 8N | 3w | 35 |
| 12 | 266965 | | yav. | 8 N | 3w | 35 |
| 13 | 266966 | 001010 | yav. | 8N | 3W | 35 |
| 14 | 268020 | | yav. | 8N | 3w | 35 |
| | 268021 | . , | yav. | 8N | 3w | 35 |
| - 16 | 268022 | | yav. | 8N | 3 W | 35 |
| 1 - 1 | 277387 | | yas. | SN | 3W | 35 |
| 18 | 217388 | DONKey #8 | yav. | 8N | 3W | 35 |
| 19 | 354048 | DONKey#9 | yav. | 8N | 3W | 35 |
| 20. | 354049 | DON Key#10 | yav. | 8N | 3W | 35 |
| | | Buzzard#1 | yav. | 7N | 3 W | 12 |
| | | Buzzard#2 | yav. | 7N | 3W | 12 |
| 233 | 362 141 | Buzzard#3 | yav. | 7N | 3W | 12 |
| | | Select # 1 | yav. | 7N | 3ω | 10 |
| | | Select#2 | yav. | 7N | 3w | 10 |
| | | Select#3 | yav. | 7N | 3W | 10 |
| | 353219 | Hog | yav. | 8N | 3w | 36 |
| | 63922 | 01d m:11#1 | yav. | 7N | 3W | 10 |
| 240 | 63923 | Old mill#2 | yav. | 7N | 3ω | 10 |

SUPPLEMENTAL ATTACHMENT May be used with the following forms for listing additional mining claims: BLM Date Check One. ☐ Affidavit of Performance of Annual Work Stamp Maintenance Fee Payment ☐ Notice of Intent to Hold Mining Claims Notice of Non-Liability for Labor and Materials Furnished AMC LINE COUNTY RECORDER CLAIM/SITE NAME RNG A NUMBER DATA (If available) NO. SEC 13 3W

United States Department of the Interior Bureau of Lam Janagement

LANDS/RECREATION & PLANNING ONE N CENTRAL AVE PHOENIX, AZ 85004 -2203

Phone: 602-417-9200

No:

2848381

Receipt

Transaction #: 2934077

Date of Transaction: 08/06/2013

CUSTOMER:

BEVERLY BROWN

10502 W CHERRY TREE LN SUN CITY,AZ 85373-1024 US

| LINE # | QTY | DESCRIPTION | REMARKS | UNIT PRICE | TOTAL |
|-----------|------|-------------|------------------|---------------|----------|
| 1 | 1.00 | | MAINT 2014/32 | - n/a - | 4480.00 |
| | | | TOTA | L: \$4 | 1,480.00 |

| | | PAYMENT INFORMATION | | |
|------------|--------------------------|---|-------------|------------|
| NOTE: Iter | ms will appear on credit | card statement as "Bureau of Land Mgmt CO" | | |
| 1 | AMOUNT: | 2240.00 | POSTMARKED: | N/A |
| | TYPE: | CASH | RECEIVED: | 08/06/2013 |
| | NAME: | KINZENBAW, DAVID 13047 N 19TH ST PHOENIX AZ 85022 US | | |
| 2 | AMOUNT: | 2240.00 | POSTMARKED: | N/A |
| | TYPE: | CREDIT CARD | RECEIVED: | 08/06/2013 |
| | | BROWN, BEVERLY 10502 W CHERRY TREE LN SUN CITY AZ 85373-1024 US | | |
| | CARD NO: | XXXXXXXXXXXX8512 | AUTH CODE: | 01714C |
| | NAME ON CARD: | BEVERLY M BROWN | | |
| | EXPIRES: | 06/2015 | | |
| | SIGNATURE: | | | |

| REMARKS | |
|---------|--|
| | |

This receipt was generated by the automated BLM Collections and Billing System and is a paper representation of a portion of the official electronic record contained therein.

| Ame 353844 | Amc 355375 |
|------------|------------|
| 353269 | 356328 |
| 351675 | 358408 |
| 354046 | 362 141 |
| 355276 | 363920 |
| 35-5354 | |

| MAINTENANCE FEE PAYMENT | | | | |
|--|-------------|-----|--------|-----|
| Claimant Name: Beverly Brown David Linzenbaw | | OHG | 2012 | |
| Address: 10502 Cherry Tree LN | | | - | NZ. |
| City: Sull City State: 47 Zip: 85373 | BLM Date | >< | 1. | SEC |
| Telephone: #623-972-0057-C.623512 1.895 | Stamp | A | | |
| E-mail address: beubrown @ Century int AL | | 2 | \geq | 90 |
| Signature Beverly Breaun / Durist Rkinger | | 2 | Ċ | |
| ☐ Check here if this is a change of address. | | | | m |

| LINE NO. | AMC NUMBER | CLAIM/SITE NAME | COUNTY RECORDER DATA (If available) | TWP | RNG | SEC |
|-------------|---------------|-----------------|--|-----|-----------|-----|
| | | Red Rooster | Maricopa | 71 | 30 | 21 |
| 2 | 354046 | Catclaw # 1 | Maricopa | 71 | 3ω | |
| 3 | 354047 | Cat claw# 2 | Marilopa | 7N | 3w | 13 |
| 4 | 355 a 77 | Catclaw #3 | Maricopa | 7N | 3ω | 24 |
| 5 | 355354 | Catclaw#4 | Maricopa | TN | 300 | 13 |
| | | Catclaw #5 | Maricopa | 7N | 300 | 24 |
| | | Cat claw # 6 | Marilopa | TN | 3W | 24 |
| 8 | 356330 | Cat Claw# 1 | Maricopa | 7N | 3ω | 24 |
| 9 | 358409 | Haveling # 1 | Marilopa | 7N | 3ω | 22 |
| 10 | 358408 | Havelina #2 | Mari Copa | 7N | 3ω | 22 |

List additional claims on Form MCF114.

Bureau of Land Management Arizona State Office

www.blm.gov/az/

No. of Claims: $\frac{33}{40} \times 140 = \frac{300}{400}$ Check No: $\frac{CC}{400} = \frac{2000}{400}$

Receipt No.: <u>2624523</u>

For BLM Use Only

Form: MCF112

Revised July 2009

This form is available from the **Arizona Department of Mines and Mineral Resources** and may be reproduced.





May be used with the following forms for listing additional mining claims: Check One.

☐ Affidavit of Performance of Annual Work

Maintenance Fee Payment

☐ Notice of Intent to Hold Mining Claims

☐ Notice of Non-Liability for Labor and Materials Furnished

| BLM Date Stamp | PHOENIX. ARIZONA | 2012 AUG -7 A 10: 4 | BLM AZ STATE OFFIC |
|----------------------|------------------|---------------------|--------------------|
| | _ | • | rr. |

| | | | | | - | 3 F14 |
|-------------|---------------|-----------------|--|-------------|-----|-------|
| LINE NO. | AMC NUMBER | CLAIM/SITE NAME | COUNTY RECORDER DATA (If available) | TWP | RNG | SEC |
| 11 | 356328 | Buzzard#1 | yav. | 7N | 3W | 12 |
| 12 | 356329 | Buzzard#2 | yav. | 7 <u>N·</u> | 3W | 12 |
| 13 | 362141 | Buzzard#3 | yav. | 1N | 3W | 12 |
| 14 | 351675 | Select#1 | yav. | 7N | 3W | 10 |
| | | Select#2 | yav. | 7N | 3w | 10 |
| 16 | 351477 | Select#3 | yav. | 7N | 3W | 10 |
| 17 | 353269 | Hog | Yav. | 8N | 3W | 36 |
| | | 01d M:11+1 | VaV. | 7N | 3W | 10 |
| 19 | 363923 | Old M:11#2 | yav. | 7N | BW | 10 |
| 20 | 355276 | Brass King | Maricopa | 7N | 3W | 21 |
| 21 | 363920 | Catclaw#8 | Maricopa | 7N | 3W | /3 |
| 22 | 363921 | Catclaw#9 | Marilopa | 71 | 3W | 13 |
| | | | | | | |
| | | | | | | |
| | | | | | | |
| | | | | | | |
| | | | | | | |
| | | | | | | |
| | | | | | | |
| | | | | | | |

United States Depart of the Interior Bureau of Land Tranagement

Receipt

LANDS/RECREATION & PLANNING ONE N CENTRAL AVE PHOENIX, AZ 85004 -2203

Phone: 602-417-9200

No:

2624523

Transaction #: 2704920

Date of Transaction: 08/07/2012

CUSTOMER:

BEVERLY BROWN

10502 W CHERRY TREE LN SUN CITY,AZ 85373-1024 US

| LINE # | QTY | DESCRIPTION | REMARKS | UNIT PRICE | TOTAL |
|-----------|------|---|------------------|---------------|---------|
| 1 | 1.00 | LOCATABLE MINERALS / MINING CLAIMS-NOT NEW- UNADJUD,ONE AUTH NO. ONLY / MINING CLAIM MONEY RECEIVED CASES: AMC353844/\$3080.00 | maint 2013/22 | - n/a - | 3080.00 |
| | | | TOTA | L: \$. | 3,080. |

| | PAYMENT INFORMATION | | | | | | | |
|--|--------------------------|---|-------------|------------|--|--|--|--|
| NOTE: Iten | ns will appear on credit | card statement as "Bureau of Land Mgmt CO". | | | | | | |
| 1 | AMOUNT: | 1540.00 | POSTMARKED: | N/A | | | | |
| | TYPE: | CASH | RECEIVED: | 08/07/2012 | | | | |
| NAME: KINZENBAW, DAVID 13047 N 19TH ST PHOENIX AZ 85022 US | | | | | | | | |
| 2 | AMOUNT: | 1540.00 | POSTMARKED: | N/A | | | | |
| | TYPE: | CREDIT CARD | RECEIVED: | 08/07/2012 | | | | |
| | | BROWN, BEVERLY 10502 W CHERRY TREE LN SUN CITY AZ 85373-1024 US | | | | | | |
| | CARD NO: | XXXXXXXXXXXX8512 | AUTH CODE: | 04732C | | | | |
| | NAME ON CARD: | BEVERLY M BROWN | | | | | | |
| | EXPIRES: | 06/2015 | | | | | | |
| | SIGNATURE: | | | | | | | |

REMARKS

This receipt was generated by the automated BLM Collections and Billing System and is a paper representation of a portion of the official electronic record contained therein. Lead Ame # 5 (PB)

Amc 353844

Ame 35 6328

Amc 363920

354046

355276

358408 362141

355354

351675

355315

353269

AMC 355276 AMC 363920 AMC 353269 AMC 351675 AMC 362141 AMC 358 468 Amc 353844 Amc 354046 Amc 355376 Amc 355354 Amc 355375 Amc 356328

MAINTENANCE FEE PAYMENT

Claimant Name: Bevery Brown David KNZenbaw Address: 10502 Cherry Tree Ly. City: Sun City, State: AZ Zip: 85373

Telephone: 4,623-972-00570.6235126845

E-mail address:
Signature: Swerler Brown

Check here if this is a change of address.

| | | 3 | RE |
|-------------|-----|------------------|--------------|
| BLM Date | × × | 23 | CEIV |
| Stamp | RIZ | \triangleright | 000 |
| | 2 | 10: 53 | - |

| LINE NO. | AMC NUMBER | CLAIM/SITE NAME | COUNTY RECORDER DATA (If available) | TWP | RNG | SEC |
|-------------|---------------|-----------------|--|-----|-----|-----|
| 1 | 353844 | Red Looster | Mariappa | TN | 310 | 21 |
| 2 | 354046 | Catclaw #1 | Maricopa | 7N | 3W | 13 |
| 3 | 354047 | Catclaw #2 | Maricopa | 71 | 3W | 13 |
| 4 | 355277 | Catclaw#3 | Maricopa | 7N | 3ω | 24 |
| 5 | 35354 | Cat claw#4 | Maricopa | 71 | 3W | 13 |
| 6 | 355375 | Catclaw#5 | Maridopa | JN | 3W | 24 |
| 7 | 355376 | Catclaw#6 | Maricola | TN | 3W | 24 |
| 8 | 356330 | Cat Claw#1 | Marieopa | 71 | 3W | 24 |
| 9 | 358409 | Havelina #1 | Maricon | TN: | 3W | 22 |
| 10 | 358408 | Havelina#2 | Manicopa | 71 | 3W | 22 |

List additional claims on Form MCF114.

Bureau of Land Management Arizona State Office

www.blm.gov/az/

No. of Claims: $\frac{22}{2}$ x \$140 = $\frac{3}{2}$, 0 80

Check No: CC & Cash Init.

Receipt No.: 24/2707

For BLM Use Only

SEP 1 2011

Form: MCF112 Revised July 2009

This form is available from the Arizona Department of Mines and Mineral Resources and may be reproduced.

May be used with the following forms for listing additional mining claims: Check One.

- ☐ Affidavit of Performance of Annual Work
- Maintenance Fee Payment
- ☐ Notice of Intent to Hold Mining Claims
- ☐ Notice of Non-Liability for Labor and Materials Furnished

| BLM Date Stamp | ATOENIX. ARIZO | 2011 AUS 23 A 10: | RECEIVED |
|----------------------|----------------|-------------------|----------|
|----------------------|----------------|-------------------|----------|

| | | | | | - | л |
|-------------|---------------|-----------------|--|-----|--------------|----|
| LINE NO. | AMC NUMBER | CLAIM/SITE NAME | COUNTY RECORDER DATA (If available) | TWP | RNG | |
| 1 | 356328 | Buzzard #1 | yav. | 7N | 300 | 12 |
| 12. | 356329 | Buzzard#2 | yav. | 71 | 3w | 12 |
| 13 | 362141 | Bu22ard#3 | yav. | 7N | 3W | 12 |
| 14 | 351675 | Select#1 | Vav | TN | 3W | 10 |
| 15 | 351676 | 5elect#2 | Vav. | 7N | 3 W | 10 |
| 16 | 351677 | Select#3 | yav. | JN | 3W | 10 |
| 17 | 353269 | Hog | Yav. | 8N | 300 | 36 |
| 18 | 363912 | Old mill#1 | Vavi | 7N | 30 | 10 |
| 19 | 363923 | Old mill#2 | yav. | 7N | 3W | 10 |
| 20 | 355-27 | Brass Ring | Marilopa | 7N | 3ω | 21 |
| 21 | 363920 | Catchew#8 | Maricopa | 71 | 3W | 13 |
| 22 | 363921 | Catolaw#9 | Marilopa | TN | 3W | 13 |
| | | . / | | | | |
| | | | | | | |
| | | | | | | |
| | | | | | | |
| | | | | | | |
| | | | | | | |
| | | | | | · | |
| | | | | | | |

United States Department of the Interior Bureau of Land Management

LANDS/RECREATION & PLANNING
ONE N CENTRAL AVE

PHOENIX, AZ 85004 -2203 Phone: 602-417-9200 Receipt

No:

2412707

Transaction #: 2488058
Date of Transaction: 08/23/2011

CUSTOMER:

BEVERLY BROWN
10502 W CHERRY TREE LN
SUN CITY,AZ 85373-1024 US

| LINE # | QTY | DESCRIPTION | REMARKS | UNIT PRICE | TOTAL |
|-----------|------|---|------------------|---------------|----------|
| 1 | 1.00 | LOCATABLE MINERALS / MINING CLAIMS-NOT NEW- UNADJUD,ONE AUTH NO. ONLY / MINING CLAIM MONEY RECEIVED CASES: AMC353844/\$3080.00 | MAINT 2012/22 | - n/a - | 3080.00 |
| TOTAL: | | | | | 3,080.00 |

| | | PAYMENT INFORMATION | | |
|------------|--------------------------|---|-------------|------------|
| NOTE: Iten | ns will appear on credit | card statement as "Bureau of Land Mgmt CO". | | |
| 1 | AMOUNT: | 1540.00 | POSTMARKED: | N/A |
| | TYPE: | CASH | RECEIVED: | 08/23/2011 |
| | NAME: | KIZENBAW, DAVID 13047 N 19TH ST PHOENIX AZ 85022 US | | |
| 2 | AMOUNT: | 1540.00 | POSTMARKED: | N/A |
| | TYPE: | CREDIT CARD | RECEIVED: | 08/23/2011 |
| | · | BROWN, BEVERLY 10502 W CHERRY TREE LN SUN CITY AZ 85373-1024 US | | |
| | CARD NO: | XXXXXXXXXXXX5819 | AUTH CODE: | 02015C |
| | NAME ON CARD: | BEVERLY M BROWN | | |
| | EXPIRES: | 06/2012 | | |
| | SIGNATURE: | | | |

| | REMARKS |
|---|---------|
| - | |

This receipt was generated by the automated BLM Collections and Billing System and is a paper representation of a portion of the official electronic record contained therein.

Receipt: 2191433

HINC 353844 354046 AMC AMC 355276 Ame 355375 Amc 355354 356328 AMC AMC 358408 AMC 362141 35/675 Amc 353269 Amc 363920 AMC.

MAINTENANCE FEE PAYMENT David Kinzenbaw Claimant Name: Bever ly Brown Address: 65 **BLM** Date Stamp E-mail address Signature; Check here if this is a change of address.

| LINE NO. | AMC NUMBER | CLAIM/SITE NAME | COUNTY RECORDER DATA (If available) | TWP | RNG | SEC |
|-------------|---------------|-----------------|--|-----|-----|-----|
| 1 | 35.3844 | Red Rooster | Maricopa | | | |
| 2 | 354046 | Catolaw # 1 | Marilopa | | | |
| 3 | 354047 | Catclaw# 2 | Maricom | | | |
| X | 355277 | Catclaw#3 | Marieopa | | | |
| 5 | 355354 | Catclaw#4 | Maricopa | | | |
| 6 | 355375 | Catelaw#5 | Marieopa | | | |
| | | Catclaw#6 | Marilopa | | | |
| | | Catclaw#1 | Maricopa | | | |
| 9 | 358409 | Havalina#1 | Mariana | | | |
| 10 | 358408 | HaualiNa#2 | Maricona | | | |

List additional claims on Form MCF114.

Bureau of Land Management Arizona State Office

www.blm.gov/az/

No. of Claims: Check No: (A

Receipt No.: <u>2/9/433</u>

For BLM Use Only

Form: MCF112

This form is available from the **Arizona Department of Mines and Mineral Resources** and may be reproduced.

80


May be used with the following forms for listing additional mining claims: Check One.

☐ Affidavit of Performance of Annual Work

Maintenance Fee Payment

☐ Notice of Intent to Hold Mining Claims

☐ Notice of Non-Liability for Labor and Materials Furnished



| U NO | ace of Non-Lia | Dility for Labor and Materials | | | | 1 |
|-------------|----------------|--------------------------------|-------------------------------------|------------------------------|-----|---------------|
| LINE NO. | AMC NUMBER | CLAIM/SITE NAME | COUNTY RECORDER DATA (If available) | TWP | RNG | SEC |
| 11 | 356318 | Buzzard #1 | yav. | | | |
| 12 | 356329 | Bu220rd # 2 | yav. | | | · |
| 13 | 362141 | Buzzard +3 | Yav. | | | |
| 14 | 351675 | select#1 | Yav. | | | |
| 15 | 351676 | Select#1 | Vav. | | | |
| 16 | 351677 | Select#3 | yas. | | | |
| 17 | 353269 | 400 | yav. | | | |
| 18 | 363912 | Old M: 11#1 | Vav. | | | |
| 19 | 363 923 | old Mill#2 | Yav. | | | |
| 20 | 355276 | Bragg Ring | Marilopa | | | |
| 21 | 363920 | Onto lawys | Maricapa | | | |
| 22 | 363921 | Catolow#9 | Marilopa | | | |
| | | | | | | |
| | | | A light that when the | 9.1.3000 | | |
| | | | #NI EREL | $\mid \mathcal{N} \setminus$ | | TEA |
| | | | AUG | 2 4 2010 | | |
| | | | | | | |
| | | | | | | |
| | | | | | | |
| | I | <u> </u> | <u> </u> | | L | |



United States Department of the Interior Bureau of Land Management

LANDS/RECREATION & PLANNING ONE N CENTRAL AVE PHOENIX, AZ 85004 -2203

No:

2191433

Phone:

Transaction #: 2261191

Date of Transaction: 08/16/2010

ENTERED INTO COMPUTED

Receipt

CUSTOMER: BEVERLY BROWN

10502 W CHERRY TREE LN

SUN CITY,AZ 85373-1024 US

AUG 2 4 2010

| LINE # | QTY | DESCRIPTION | REMARKS | UNIT PRICE | TOTAL |
|-----------|------|--|--------------------|---------------|---------|
| 1 | 1.00 | LOCATABLE MINERALS / MINING CLAIMS-NOT NEW-UNADJUD,ONE AUTH NO. ONLY / MINING CLAIM MONEY RECEIVED CASES: AMC353844/\$3080.00 | MAINT (22) 2011 | - n/a - | 3080.00 |
| TOTAL: S | | | | 3,080.00 | |

| | PAYMENT INFORMATION | | | | | | |
|-----------|---|---|-------------|------------|--|--|--|
| NOTE: Ite | NOTE: Items will appear on credit card statement as "Bureau of Land Mgmt CO". | | | | | | |
| 1 | AMOUNT: | 1540.00 | POSTMARKED: | N/A | | | |
| | TYPE: | CASH | RECEIVED: | 08/16/2010 | | | |
| | | BROWN, BEVERLY 10502 W CHERRY TREE LN SUN CITY AZ 85373-1024 US | | | | | |
| 2 | AMOUNT: | 1540.00 | POSTMARKED: | N/A | | | |
| | TYPE: | CREDIT CARD | RECEIVED: | 08/16/2010 | | | |
| | mental of collections and company control of a | BROWN, BEVERLY 10502 W CHERRY TREE LN SUN CITY AZ 85373-1024 US | | | | | |
| | CARD NO: | XXXXXXXXXXXX2786 | AUTH CODE: | 07634B | | | |
| | NAME ON CARD: | BEVERLY BROWN | | | | | |
| | EXPIRES: | 05/2012 | | | | | |
| | SIGNATURE: | | | | | | |

REMARKS

This receipt was generated by the automated BLM Collections and Billing System and is a paper representation of a portion of the official electronic record contained therein.

AMC 363920 AMC AMC 354046 AMC 355354 Ame 355375 AMC AMC 356 328 358408 Amo 362 141 Amc AMC 351675 AMC 353269

| MAINTENANCE FEE PAYMENT | | | 7 | |
|---|----------------------|------------------|---------------------|--------------------|
| Claimant Name: Belle 14 Brown David Kin zen baw Address: 10502 Cherry Tree LV i City: Sun City: State: 42 Zip: 85373 Telephone: 23 972-0057 E-mail address: Signature: Devulus Brown Check here if this is a change of address. | BLM Date Stamp | PHOENIX, ARIZONA | 108 AUG 12 A 10: 34 | M. AZ STATE OFFICE |

| | | T | | | | |
|-----|---------------|-----------------|--|-----|-----|-----|
| NO. | AMC NUMBER | CLAIM/SITE NAME | COUNTY RECORDER DATA (If available) | TWP | RNG | SEC |
| 1 | 353844 | Red Rooster | Marilopa | 70 | 30) | 21 |
| 2 | 354046 | (PAT Claw#1 | Marionna | TN | 301 | 12 |
| 3 | 354 047 | Catclaw # 2 | Maricola | TN | 30 | 13 |
| | 355 277 | Catolow#3 | Maripong | 71/ | 310 | 24 |
| H | 355354 | Catclaw#4 | Marionea | TN | 36 | 12 |
| 6 | 355 375 | Patclaw #5 | Marieogg | 71/ | 311 | 24 |
| 7 | 355376 | Catelaw#6 | Marienpa | 71/ | 21/ | 24 |
| 8 | 356 330 | Catclaw#1 | Marilaga | 71/ | 311 | 24 |
| 9 | 358 409. | Have ling#1 | Mariaga | 71 | 31/ | 22 |
| 10 | 358 408 | Havelina#2 | Marilona | 7N | 34/ | 22 |

List additional claims on Form MCF114.

Bureau of Land Management Arizona State Office www.az.blm.gov

No. of Claims: $2 \times 125 = 2,750$

Check No: Cash & ck 407 onit. _____

Receipt No.:/75

For BLM Use Only

Form: MCF112

Revised July 2005

This form is available from the Arizona Department of Mines and Mineral Resources and may be reproduced.

ENTERED INTO COMPUTER

May be used with the following forms for listing additional mining claims:

Check One.

☐ Affidavit of Performance of Annual Work

Maintenance Fee Payment

Notice of Intent to Hold Mining Claims

Notice of Non-Liability for Labor and Materials Furnished

B.L.M. AZ STATED

2008 AUG 12 A

PHOENIX. ARIZON

BLM
Date
Stamp

| | | | is rumished L | | 2 5 | - 5 0 |
|-------------|---------------|-----------------|-------------------------------------|-----|-----|------------------|
| LINE NO. | AMC NUMBER | CLAIM/SITE NAME | COUNTY RECORDER DATA (If available) | TWP | RNE | ∰\$EC |
| 1 | 356328 | | yau, | 7N | 3W | 12 |
| 12 | 356329 | Buzzard #2 | ýau. | 7N | 3w | 12 |
| 13 | 362 141 | | yau. | TN | 3 W | 12 |
| 14 | 351675 | | yav. | TN | 3W | 10 |
| 15 | 351676 | | yav. | TN | 3W | 16 |
| | 351677 | Select#3 | yav. | 7N | 3W | 10 |
| | 353249 | Hog | yav. | 8N | 3w. | 36 |
| 1 1 | 363922 | Old Mill *1 | yav. | 7N. | 3W | 10 |
| | 363923 | 0 1d M:11 # 2 | yau, | 1N, | 3W | 10 |
| | 355276 | Brass Ring | marilopa | 71 | 3W | 21 |
| 21. | 263920 | CA+Claw#8 | Maricopa | 7N | 3W | 13 |
| 00 | 363921 | Cat claw#9 | Marilopa | 7N | 3W | 13 |
| | | | | | | |
| | | | | | | |
| | | | - / | | | |
| | | | | | | |
| | | | | | | |
| | | | | | | |
| | | | | | | |

.United States Departreet of the Interior Bureau of Land Wanagement

BUSINESS & SUPPORT SVCS DIV ONE N CENTRAL AVE SUITE 800 PHOENIX, AZ 85004 -4427

Phone: (602) 417-9200

No:

1759109

Receipt

Transaction #: 1816595

Date of Transaction: 08/12/2008

CUSTOMER: DAVID KINZENBAW

BEVERLY BROWN

10502 CHERRY TREE LN SUN CITY,AZ 85373

| LINE # | QTY | DESCRIPTION | REMARKS | UNIT PRICE | TOTAL | | |
|-----------|------------------|---|------------------|---------------|---------|--|--|
| 1 | 1.00 | LOCATABLE MINERALS / MINING CLAIMS-NOT NEW- UNADJUD,ONE AUTH NO. ONLY / MINING CLAIM MONEY RECEIVED (455) CASES: AMC353844/\$2750.00 | MAINT 2009/22 | - n/a - | 2750.00 | | |
| | TOTAL: \$2,750.0 | | | | | | |

PAYMENT INFORMATION 1 AMOUNT: \$1,375.00 POSTMARKED: N/A TYPE: CASH RECEIVED: 08/12/2008 NAME: BEVERLY BROWN KINZENBAW, DAVID 10502 CHERRY TREE LN SUN CITY AZ 85373 2 AMOUNT: \$1,375.00 POSTMARKED: N/A TYPE: CHECK RECEIVED: 08/12/2008 CHECK NO: 4070 NAME: BEVERLY BROWN KINZENBAW, DAVID 10502 CHERRY TREE LN SUN CITY AZ 85373

| REMARKS | |
|---------|--|
| | |
| | |

This receipt was generated by the automated BLM Collections and Billing System and is a paper representation of a portion of the official electronic record contained therein.

| EAD FILE NUMBERS: | 353844 356328 | 363 |
|---------------------------|----------------------|-----------------------|
| | 354046 362141 | |
| | 355276 351675 | |
| | 355354 353269 | |
| | 355 275 362917 | |
| 6 | 356228 212022 | |
| 3 | 58 408 3659 JS | |
| LEAD AMC SERIAL NUMBER | AMC SERIAL NUMBER(S) | NUMBER OF CLAIM(S) |
| 353844 | | /. |
| 354046 | 354047,46 | 2 |
| 355276 | 355-271 | (4) |
| 355354 | | 1 |
| 355375 | 355,376,75 | 2 |
| 356328 | 356330 | 1 |
| 358408 | 358408,09 | 2 |
| 356328 | 356328,29 | 2 |
| 362141 | | 1 |
| 351675 | 35/675, 76, 77 | 3 |
| 53269 | | 1 |
| 362917 | 363922 | 1 |
| 63923 | | / |
| 35216 | | * |
| 63920 | 363920 | 9 |
| 63421 | | |
| | ENTERED INTO C | OMPUTER |
| | 8/21/07 8 | 99 |
| | | |
| | | |

| MAINTENANCE FEE PAYMENT | | | | - w | |
|--|---------------|------|---------------------|----------------|---|
| Claimant Name: Bevery Brown David Kizenban | | 0HG | 100 | -3 | 7 |
| Address: 10502 Cherry Tree LN | | E. | AUG | AZ. | |
| City: Sup Of State: 42 Zip: 85373 | BLM | IX. | $\overline{\omega}$ | ECEI ST/ | |
| Telephone: 623-970-0057 | Date Stamp | ARI | ~ | ATE | 1 |
| E-mail address: | Stamp | ZONA | 5 | 97 | |
| Signature: Burlly Brown | | Ā | = | FIC | 1 |
| Check here if this is a change of address. | | | 6 | m | |
| | | | - | | 1 |

| LINE | AMC | | Tall | | | Es es |
|-------|----------|-----------------|-------------------------------------|-------|-----|-------|
| NO. | NUMBER | CLAIM/SITE NAME | COUNTY RECORDER DATA (If available) | TWP | RNG | SEC |
| | 353 844 | | Maricopa | 7/ | BW | 21 |
| 2 L | 354046 | OAtchw #1 | Mari Copa | JN | 3w | 13 |
| 3 | 354 047 | CatClaw #2 | Maricopa | JN | 3W | 13 |
| 4 | 356 277 | Ostolaw#3 | Marilopa | 7N | 3W | 24 |
| 1.97 | 356 354 | Cotclaw#4 | Mari Cola | IN | 3W | 13 |
| 3 4 3 | 355 375 | Catclaw #5 | Maricopa | TN | 3w | 24 |
| 1 | 353376 (| ratclaw#6 | Maricona | JN: | 3 W | 24 |
| | | Patolaw#7 | Marilopa | 7N 3 | 3W | 24 |
| 6 | 58 409 4 | Havalina #1 | Maricopa | 71/ = | 3w | 12 |
| 0 3 | 58 408 F | avalina#2 | Marilopa | 7/13 | 3 W | 22 |

List additional claims on Form MCF114.

Bureau of Land Management Arizona State Office www.az.blm.gov

No. of Claims: Check No: CC ECO

Receipt No.: _

For BLM Use Only

Form: MCF112

This form is available from the Arizona Department of Mines and Mineral Resources and may be reproduced.

May be used with the following forms for listing additional mining claims: Check One.

Affidavit of Performance of Annual Work

Maintenance Fee Payment

Notice of Intent to Hold Mining Claims

Notice of Non-Liability for Labor and Materials Furnished

| | | | 89 |
|----------------------|------------------|----------------------|-----------------------|
| BLM Date Stamp | PHOENIX, ARIZONA | 1007 AUG 13 A 10: 46 | BL.M. AZ STATE OFFICE |

| | | 7 | | idis i diffisfied | The second secon | | | ,., |
|--------|-------------|--------------------|-----------------|-------------------|--|-----|-----|-----|
| | LINE NO. | AMC NUMBER | CLAIM/SITE NAME | COUNTY RE | CORDER lable) | TWP | RNG | SEC |
| 4 | 14 | | Buzzard #1 | Vav. | | 201 | 3ω | 13 |
| | 12 | 356399 | 2 strang # 2 | yav. | | TN | 3W | 12 |
| L | 13 | 362141 | Buzzard#3 | Yau. | | TN | 3w | 12 |
| 1 | 1 | 36/675 351/27/2 | Select #1 | yav. | 3 | 7N | 3 W | 10 |
| 11. | | 351/77 | Select # 2 | Yav. | | 7N | 3 W | 10 |
| | | 35 3269 | Select#3 | yau | | 7N | 3W | 10 |
| 362917 | 18 = | 31-3922 | pla millel | Yau | | 8N | 3 W | 34 |
| 11/ | 19 3 | 363923 | Old mill to | Yav. | | | 3 W | 10 |
| 4 | 20 3 | 365276 | Brass Riah | yav | 0- | | 3W | 10 |
| 4 | 1 | 363920 | A+Claw#8 | Marien | a . | - I | 3w | 21 |
| 11 | 22 3 | 363921 (| Patolaw#9 | Marila | 00 - | | 3W | 13 |
| | | | | | ya | 110 | 2W | 13 |
| - | \dashv | | | | | _ | | |
| - | | | | | | _ | | |
| - | | | | | | | | |
| - | + | | | | | _ | | |
| - | | | | | | | - | |
| | | | | á . | | -+ | _ | |
| | | | | | | | | 1 |

United States Department of the Interior

Bureau of Land Management

BUSINESS & SUPPORT SVCS DIV ONE N CENTRAL AVE SUITE 800 PHOENIX, AZ 85004 -4427

Phone: (602) 417-9200

Receipt

No:

1542178

Transaction #: 1593527
Date of Transaction: 08/13/2007

CUSTOMER: BEVERLY BROWN
DAVID KIZENBAW
10502 CHERRY TREE LN
SUN CITY,AZ 85373

| LINE # | QTY | DESCRIPTION | REMARKS | UNIT PRICE | TOTAL | |
|-----------|-----------------|---|----------|---------------|---------|--|
| 1 | 1.00 | LOCATABLE MINERALS / MINING CLAIMS- NOT NEW-UNADJUD,ONE AUTH NO. ONLY / MINING CLAIM MONEY RECEIVED (455) CASES: AMC353844/\$2750.00 | 22 22 | - n/a - | 2750.00 | |
| | TOTAL: \$2,750. | | | | | |

| PAYMENT INFORMATION | | | | | | | | |
|---------------------|--|---|-------------|------------|--|--|--|--|
| NOTE: I | NOTE: Items will appear on credit card statement as "Bureau of Land Management". | | | | | | | |
| 1 | AMOUNT: | \$1,375.00 | POSTMARKED: | N/A | | | | |
| | TYPE: | CASH | RECEIVED: | 08/13/2007 | | | | |
| , | NAME: | DAVID KIZENBAW BROWN, BEVERLY 10502 CHERRY TREE LN SUN CITY AZ 85373 | | | | | | |
| 2 | AMOUNT: | \$1,375.00 | POSTMARKED: | N/A | | | | |
| | TYPE: | CREDIT CARD | RECEIVED: | 08/13/2007 | | | | |
| | | DAVID KIZENBAW BROWN, BEVERLY 10502 CHERRY TREE LN SUN CITY AZ 85373 | | | | | | |
| | | XXXXXXXXXXXX2786 | AUTH CODE: | 00052Z | | | | |
| | NAME ON CARD: | BEVERLY M BROWN | | | | | | |
| | EXPIRES: | 04/30/2009 | | | | | | |
| | SIGNATURE: | | | | | | | |

AMC 351675 353269

354046 355276 355375

356328

362141

353844

355354

358408

| MAINTENANCE FEE PAYMENT | <u></u> | - F | |
|--|---------|-----|----------|
| Claimant Name: Beverly Brown / David Kinzenbaw | HOENIX | AUG | RE AZ |
| Address: 10502 Cherry Ther LN | | 8 | STA |
| City: Sun Citstate: 42 Zip: 85373 BLM Date | \RIZ | D | E E |
| Telephone: 623-972-0057 Stamp | ARIZONA | ** | 979 |
| E-mail address: | | 0 | 쯢 |
| Signature: Sevely Brown | | | |
| Check here if this is a change of address. | | | |

| LINE NO. | AMC NUMBER | CLAIM/SITE NAME | COUNTY RECORDER DATA (If available) | TWP | RNG | SEC |
|-------------|---------------|-----------------|--|-----|-----|-----|
| 1 | 353 844 | Red Rooster | Marieopa | 7N | 3W | 21 |
| 2 | 354046 | Catclaw #1 | Maricopa | 71 | 3w | 13 |
| 3 | 354047 | Catclaw#2 | Maricopa | 7N | 3w | 13 |
| 4 | | Catclaw#3 | Marilopa | 7N | 3 W | 24 |
| 5 | | Catelaw# 4 | Maricopa | 7N | 3W | 13 |
| 6 | 355,375 | Catclaw#5 | Maricopa | 2N | 3W | 24 |
| 7 | 355376 | Catclaw#6 | Marieopa | 7N | 3W | 24 |
| 8 | 356 330 | Catclaw# 7 | Marieopa | 7N | 3W | 24 |
| 9 | 358 409 | Havalina#1 | Marilopa | 7N | 3w | 22 |
| 10 | 358 408 | Havalina#2 | Maricopa | 7N | 3W | 22 |

List additional claims on Form MCF114.

Bureau of Land Management Arizona State Office www.az.bim.gov No. of Claims: 22 x \$125 = 2,750 -

Check No.#3644/Cash Unit. +MC

Receipt No.: 1329770

For BLM Use Only

Form: MCF112

Revised July 2005

This form is available from the Arizona Department of Mines and Mineral Resources and may be reproduced.

ENTERED INTO COMPUTER

AUG 11 2006 PB

May be used with the following forms for listing additional mining claims:
Check One.

Affidavit of Performance of Annual Work

Maintenance Fee Payment

☐ Notice of Intent to Hold Mining Claims

Notice of Non-Liability for Labor and Materials Furnished

| BLM Date Stamp | PHOENIX, ARIZONA | 200h AUG -8 A 1: | B:L.M. AZ STATE OFF |
|----------------------|------------------|------------------|---------------------|
|----------------------|------------------|------------------|---------------------|

| The state of | | | | | | - |
|--------------|---------------|-----------------|-------------------------------------|-----|-----|-----|
| LINE NO. | AMC NUMBER | CLAIM/SITE NAME | COUNTY RECORDER DATA (If available) | TWP | RNG | SEC |
| 11 | 356328 | Buzzard#1 | Yau | 7N | 3w | 12 |
| | | Bazzard #2 | yav | 7N | 3W | 12 |
| | | Buzzard #3 | yav. | 7N | 3W | 12 |
| 14 | 351675 | Select #1 | yav. | 7N | 3W | 10 |
| | 351676 | Select#2 | yav. | 7N | 3W | 10 |
| 1 1 | 351677 | Select#3 | yav. | 7N | 3W | 10 |
| 17 | 353269 | | yav. | 8N | 3W | 36 |
| 18 | 363 922 | 018 M:1/#1 | Yav. | 7N | 3W | 10 |
| 19 | 363 923 | 01d Mill*2 | yav. | 7N | 3W | 10 |
| | ENTERE | D INTO COMPUTER | | | | |
| | | AUG 11 2006 (B | | | | |
| | | | | | | |
| | | | | | | |
| | | | | | | |
| | | | | | | |
| | | | | | | |
| | | | | | | |
| | | | | | | |
| | | | | | | |

| SUPP | LEMENTAL A | TTACHMENT | | | | | |
|---------------------------------------|---|--------------------------------|--|----------------------|-----|-----------------|--------------------|
| additio Check □ A M M □ N | nal mining cla One. ffidavit of Perfo aintenance Fe otice of Intent | ormance of Annual Work | s Furnished | BLM Date Stamp | , | PHOENIX, ARIZON | B.L.M. AZ STATE OF |
| LINE NO. | AMC NUMBER | CLAIM/SITE NAME | COUNTY RECO | ORDER ole) | TWP | RNO | SEC. |
| 20 | 355276 | Brass Ring | Marilo Mario Mario | pa. | 7N | 3W | 21 |
| 21 | 363921 | Catllaw#8 | Maric | Popa | 71 | 3W | 13 |
| 23 | BELL D. D. DECK | CatClaw#9 | Maria | opa | 71 | 3w | 13 |
| | ENTERED | NTO COMPUTER AUG 11 2006 /6 | | • | | | |
| | | 77 2000 79 | | | | | |
| | | | | | | | |
| | | , | | | | | |
| | | | | | - | | ye v |
| | | | | | | | |
| | | | | | | | |
| | | | ************************************** | | | | |
| | | | | | | | |
| | | | | | | | |
| | | | | | | | |
| | | , | | | | | |
| | | | | | | | |
| | | | | | | | |
| | | | | | | | |

United States Department of the Interior Bureau of Land Management

BUSINESS & SUPPORT SVCS DIV ONE N CENTRAL AVE PHOENIX, AZ 85004 -2203 Phone: (602) 417-9200 Receipt

No:

1329770

Transaction #: 1374773

Date of Transaction: 08/08/2006

CUSTOMER: BEVERLY BROWN
DAVID KINZENBAW
10502 CHERRY TREE LN
SUN CITY,AZ 85373

| LINE # | QTY | DESCRIPTION | REMARKS | UNIT PRICE | TOTAL |
|-----------|-------|---|------------------|---------------|---------|
| 1 | 1.00 | LOCATABLE MINERALS / MINING CLAIMS-NOT NEW- UNADJUD,ONE AUTH NO. ONLY / MINING CLAIM MONEY RECEIVED (455) CASES: AMC353844/\$2750.00 | MAINT 2007/22 | - n/a - | 2750.00 |
| | TOTAL | | | | |

| | | PAYMENT INFORMATION | 1 | |
|---|-----------|--|----------------------|---|
| 1 | AMOUNT: | \$1,375.00 | POSTMARKED: N/A | |
| 1 | TYPE: | CASH | RECEIVED: 08/08/2006 | 5 |
| | | DAVID KINZENBAW BROWN, BEVERLY 10502 CHERRY TREE LN SUN CITY AZ 85373 | | |
| 2 | AMOUNT: | \$1,375.00 | POSTMARKED: N/A | |
| | TYPE: | CHECK | RECEIVED: 08/08/2006 | 5 |
| | CHECK NO: | 3644 | | |
| | 11 | DAVID KINZENBAW BROWN, BEVERLY 10502 CHERRY TREE LN | | |

| REMARKS | |
|---------|--|
| | |
| | |

This receipt was generated by the automated BLM Collections and Billing System and is a paper representation of a portion of the official electronic record contained therein.

United States Department of the Interior Bureau of Land Management

BUSINESS & SUPPORT SVCS DIV 222 N CENTRAL AVE PHOENIX, AZ 85004 -2203 Phone: (602) 417-9200

Receipt No: 1141627

Transaction #: 1180866 Date of Transaction: 08/30/2005

AMC 266964 268020 AMC AMC 277387 **CUSTOMER: BEVERLY M BROWN** AMC 354046 10502 CHERRY TREE LN AMC 356328 SUN CITY, AZ 85373 AMC 362141

AMC 353844 AMC 355354 AMC 355375 AMC 358408

AMC 351675 353269 AMC AMC 363920

UNIT LINE # OTY DESCRIPTION REMARKS TOTAL PRICE LOCATABLE MINERALS / MINING CLAIMS-NOT NEW-UNADJUD, ONE AUTH 1 1.00 NO. ONLY / MINING CLAIM MONEY MAINT 2006/32 - n/a -4000.00 RECEIVED (455) CASES: AMC266964/\$4000.00

TOTAL:

\$4,000.00

| NOTI | E: Items will appear or | n credit card statement as "Bureau of | f Land Management". | |
|------|-------------------------|---|---------------------|---|
| 1 | AMOUNT: | \$1,665.00 | POSTMARKED: | N/A |
| | TYPE: | CREDIT CARD | RECEIVED: | 08/30/2005 |
| | NAME: | BROWN, BEVERLY M 10502 CHERRY TREE LN SUN CITY AZ 85373 | | |
| | CARD NO: | XXXXXXXXXXXX2786 | AUTH CODE: | 008232 |
| | NAME ON CARD: | BROWN/BEVERLY | | *************************************** |
| | EXPIRES: | 04/30/2008 | | *************************************** |
| | SIGNATURE: | | | |
| 2 | AMOUNT: | \$1,335.00 | POSTMARKED: | N/A |
| | TYPE: | CHECK | RECEIVED: | 08/30/2005 |
| | CHECK NO: | 3467 | | |
| | NAME: | BROWN, BEVERLY M 10502 CHERRY TREE LN SUN CITY AZ 85373 | | |
| 3 | AMOUNT: | \$1,000.00 | POSTMARKED: | N/A |
| | TYPE: | CHECK | RECEIVED: | 08/30/2005 |
| | CHECK NO: | 1001 | | |
| | Calle Copper | BROWN, BEVERLY M 10502 CHERRY TREE LN SUN CITY AZ 85373 | | |

REMARKS

This receipt was generated by the automated BLM Collections and Billing System and is a paper representation of a portion of the official electronic record contained therein.

| MAINTENANCE FEE PAYMENT | | · · · · · · · · · · · · · · · · · · · | . | |
|--|----------------------|---------------------------------------|---------------------|------------------------|
| Claimant Name: Bevery Brown Address: 10502 Cherry Tree hv. City: State: A2 Zip: 85.373 Telephone: 623 972 00.57 E-mail address: 1 Signature: Bevery Brown Check here if this is a change of address. | BLM Date Stamp | PHOENIX, ARIZONA | 2005 AUG 30 🗁 2: 37 | B.L.M. AZ STATE OFFICE |
| · | | | | |

| LIN | constraint and the billion has a few and the state of the | CLAIM/SITE NAME | COUNTY RECORDER DATA (If available) | TWP | RNG | SEC |
|-----|--|---------------------------------------|-------------------------------------|-----|-----|-----|
| 1 | 266 964 | DONKey #1 | Vav. | 8N | 3W | 35 |
| 2 | 266 965 | DONKey #2 | Yav | 8 N | 3W | 35 |
| 3 | 266 966 | DONKey #3 | Vav. | 8N | 3W | 35 |
| 4 | 268 020 | , , | Vav | 8N | 3W | 35 |
| 5 | 268 021 | · · · · · · · · · · · · · · · · · · · | Val. | BN | 3W | 35 |
| 6 | 268 022 | DONKEY #6 | Vav | 81 | 3 W | 35 |
| 7 | 277 387 | DONKey#7 | yav. | 8 N | 3W | 35 |
| 8 | 277 388 | DONKEY#8 | VaV. | 8N | 3W | 35 |
| 9 | 354048 | DONKey#9 | Vav | 8 N | 3 W | 35 |
| 10 | 354. 049 | DONKEY#110 | Vav | 8N | 3 W | 35 |

List additional claims on Form MCF114.

Bureau of Land Management Arizona State Office www.az.blm.gov

No. of Claims:

Check No: (k *3467 Init. # 100) & CC // 4/62*
Receipt No.: '______// 1/62*

For BLM Use Only

Form: MCF112

Revised July 2005

This form is available from the Arizona Department of Mines and Mineral Resources and may be reproduced.


May be used with the following forms for listing additional mining claims: Check One.

Affidavit of Performance of Annual Work

Maintenance Fee Payment

☐ Notice of Intent to Hold Mining Claims

☐ Notice of Non-Liability for Labor and Materials Furnished



| - 190 | Mark the | The second secon | T | | | |
|-------------|---------------|--|--|-----|-----|-----|
| LINE NO. | AMC NUMBER | CLAIM/SITE NAME | COUNTY RECORDER DATA (If available) | TWP | RNG | SEC |
| 71 | 356.358 | Bu22ard #1 | Yau. | 7N | 3w | 12 |
| 12 | I . | Buzzard#2 | Yav. | 7N | 3W | 12 |
| 13 | I . | Bu22ard#3 | Yav. | 7N | 3W | 12 |
| 14 | 1 | Select#1 | Yav. | 7N | 3W | 10 |
| 15 | l i | Seleut#2 | yav. | 7N | 3W | 10 |
| 16 | | Select#3 | yav. | TN | 30 | 10 |
| 17 | 353 269 | | yav. | 8N | 3W | 36 |
| 18 | i i | old mill#1 | yav, | 7N | 3W | .10 |
| 19 | 363923 | Old M:11 #2 | Yav, | フル | 3 W | 10 |
| | | | | | | |
| | | | | | | |
| | | | | | | |
| | | | | | | |
| | | | | | | |
| | | | | | | |
| | | | | | | |
| | | | | | | |
| | | | | | · | |
| | | | | | | |

Form MCF114 Revised June 2005

This form is available from the Arizona Department of Mines & Mineral Resources and may be reproduced.

| MAINTENANCE FEE PAYMENT | | | | |
|---|-------------|---------|----------|-----------|
| Claimant Name: Bever y Brown Diwid Kinzenber Address: 10.502 (herry Tree LN City: SUN City State: #1 Zip: 85373 | BLM Date | PHOENIX | 2005 AUG | B.L.M. AZ |
| Telephone: <u>623-912-0057</u> | Stamp | ×. | 30 | ST. |
| E-mail address: | | RI | TI | ATE |
| Signature: Sully Brown | | NOZ | ري اي | D OF |
| Check here if this is a change of address. | | A | | 7 |
| • • • • • • • • • • • • • • • • • • • | | | ထ | نب |

| LIN NC | arrier 10 Charles Children and The Tall Children | CLAIM/SITE NAME | COUNTY RECORDER DATA (If available) | TWP | RNG | SEC |
|-----------|--|-----------------|-------------------------------------|-----|-----|-----|
| 1 | 353844 | RED ROOSTER | MARICOPA | 71 | 3w | 21 |
| 2 | 354046 | CAT CLAW#1 | MARICOPA | 7N | 300 | 13 |
| 3 | 354047 | CAT CLAW #2 | MARICOPA | 7N | 3W | 13 |
| 4 | 355277 | CAT CLAW #3 | MARICOPA | 71 | 3W | 24 |
| 5 | 355.354 | CAT CLAW # 4 | MARICOPA | TN | 3W | 13 |
| 6 | 355375 | CAT Chant #5 | MARICOPA | 7N | 3W | 24 |
| 7 | 355376 | CAT CLAW # 6 | MARICOPA | 711 | 3W | 24 |
| 8 | 356 330 | CAT CLAW #7 | MARICOPA | 7N | 3W | 24 |
| 9 | 358409 | HAVALINA #1 | MARICOPA | 71 | 300 | 22 |
| 10 | 358408 | HAVALINA #2 | MARICOPH | 70 | 300 | 22 |

List additional claims on Form MCF114.

Bureau of Land Management Arizona State Office www.az.blm.gov

x \$125 = 1,625No. of Claims: _

Editor i

Check No: <u>Ch</u> #3467 Init. Receipt No.: <u>£ CC //4/6</u>27

For BLM Use Only

Form: MCF112

Revised July 2005

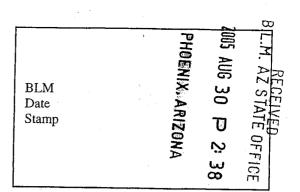
This form is available from the Arizona Department of Mines and Mineral Resources and may be reproduced.

May be used with the following forms for listing additional mining claims: Check One.

☐ Affidavit of Performance of Annual Work

Maintenance Fee Payment

Notice of Intent to Hold Mining Claims
Notice of Non-Liability for Labor and Materials Furnished



| an instrume | ar to the contract | | | | | |
|-------------|--------------------|-----------------|-------------------------------------|-----|-------------|-----|
| LINE NO. | AMC NUMBER | CLAIM/SITE NAME | COUNTY RECORDER DATA (If available) | TWP | RNG | SEC |
| // | 355276 | CAT CLAW9 | MARICOPA | 7N | 3 W | 21 |
| 12 | 363920 | CAT CLAWS | MARICOPA | 7N | 3w 3w | 13 |
| /3 | 36392 | CAT CLAW9 | MARICOPA | 7N | 300 | 13 |
| | | | | | | |
| | | | | | | |
| | | | | | | |
| | | | | | | |
| | | | | | | |
| | | | | · . | | |
| | | | | | | |
| | | | | | | |
| | | | | | | |
| | | | | | | |
| | | | | | | |
| | | | | | | |
| | | · | | | | |
| | | | | | | |
| | | | | | | |
| | | | | | | |

Form MCF114 Revised June 2005

This form is available from the Arizona Department of Mines & Mineral Resources and may be reproduced.

RE19/14/05

LEAD FILE NUMBERS AMC 266964; 268020; 277387; 351675; 353269; 353844; 354046; 355276; 355354; 355375; 356328; 358408; 36214)

| AMC NUMBER (S) | AMOUNT | LEAD FILE NUMBER |
|-----------------|-----------|---------------------|
| 266964-266966 | 375 | AMC 266964 |
| 268020 - 268022 | 375 | 268020 |
| 277387 - 277388 | 250 | 277387 |
| 351675-351677 | 375 | 351675 |
| 353269 | 125 | 353269 |
| 753844 | 125 | 353844 |
| 354046-354049 | 500 | 354046 |
| 355276-355277 | 250 | 355276 |
| 355354 | 125 | 355354 |
| 355375-355376 | 250 | 355375 |
| 356328 - 356330 | 375 | 356328 |
| 358408 - 358409 | 250 | 358408 |
| 362141 | 125 | 362141 |
| | | |
| | | |
| | | |
| | | |
| | , | |
| | | |
| N . | | |
| | | |
| | | |
| | | |
| | | Verified 8/30/04 PB |
| GRAND TOTAL: | \$ 3500°° | |

MAINTENANCE FEE PAYMENT

BUREAU OF LAND MANAGEMENT 222 N CENTRAL AVENUE PHOENIX, AZ 85004 602-417-9200 www.az.blm.gov

Mining Claim Maintenance Fee Payment of \$125 per claim/site is due on or before September 1, 20 6 , in lieu of assessment work for the upcoming assessment year beginning September 1 of the year noted above.

B.L.M. RECEIVED
RECEI

| AMC NUMBER | CLAIM/SIŢE NAME | COUNTY RECORDER DATA | SEC | TWP | RNG |
|------------|-----------------|----------------------|-----|-----|------|
| 266 964 | DONKEY #1 | YAV. | 35 | 8n | 3W |
| 266965 | DONKEY #2 | YAU. | 35 | SN | 30 |
| 266 966 | DONKEY #3 | YAV. | 35 | 8N | 30 |
| 268020 | DONKEY #4 | YAV. | 3,5 | SN | 3.00 |
| 268021 | DONKEY #5 | YAV. | 35 | 8N | 300 |
| 268022 | DONKEY # 6 | YAU. | 35 | 5N | 3w |
| 277387 | DONKEY #7 | YAV- | 35 | 8N | 3/0 |
| 277388 | DONKEY #8 | YAU. | 35 | SN | 300 |
| 354048 | DONKEY #9 | YAU. | 35 | 8N | 300 |
| 354049 | DONKEY #10 | YAU | 35 | SN | 300 |

List additional claims on the reverse side of this form.

Check here if this is a change of address.

| CLAIMANT NAME: Beverly Brooks |
|--|
| ADDRESS: 10502 Cherry Tree LN |
| CITY: SUN (1+4 STATE: A5, ZIP: 85373 |
| PHONE: 623-972-0057 |
| SIGNATURE: Devely Brown |
| Claimant or agent must sign to record with the County. |

| No of Claims: $\frac{1}{2}$ × \$125 = $\frac{2}{3}$, $\frac{125}{3}$. |
|--|
| Check No: CC & CQS/ Init:: \\ \(\frac{\frac{1}{2}C}{2} \) Express \(\frac{1}{2}C \) Check \(\frac{1}{2}C \) Company \(\frac{1}C \) Company \(\frac{1}{2 |
| Receipt No: <u>93/767</u> |
| FOR BLM USE ONLY |
| JIVIN DIE |

FORM APPROVED OMB NO. 100-Expires: December 31, 2006

(July 2004)

| AMC NUMBER | CLAIM/SITE NAME | COUNTY RECORDER DATA | SEC | TWP | RNG |
|------------|-----------------|----------------------|-----|-----|------|
| 356 328 | BUZZARD # 1 | YAV- | /2 | 7~ | 300 |
| 356 329 | BUZZARD #2 | YAV. | 12 | 72 | 3 w |
| 362 141 | BUZZARD #3 | YAV. | 12 | 70 | 300 |
| 351675 | SELECT # 1 | YAU. | 10 | 71 | 300 |
| 351676 | SELECT #2 | YAU. | 10 | 71 | 3 cu |
| 351677 | SELECT #3 | YAV. | 10 | 71 | 34 |
| 353269 | 406 | YAU. | 36 | 8N | 34 |
| | | YAU. | , | | |
| | | YAV. | | | |
| | | YAV. | | | |

43 CFR 3833.0-5(e) (August 30, 1994) requires that the names and current addresses of all owners shall be identified on all instruments to be recorded or filed.

| Name: | | Address: | | | | |
|-------|--------|-----------|------|----|-------------------|---------------------------------------|
| City: | | | | | Change of address | ¢±,16 |
| Name: | | Address: | | | | |
| City: | State: | | Zip: | [] | Change of address | |
| Name: | | Address: | | | | |
| City: | State: | · · · | Zip: | | Change of address | |
| Name: | | Address: | | | | · · · · · · · · · · · · · · · · · · · |
| City: | State: | | Zip: | [] | Change of address | |
| Name: | · | _Address: | | | ; | |
| City: | | | | | | |

PRIVACY ACT STATEMENT – This information is being collected pursuant to 30 U.S.C. 28, 43 CFR 3833.2, and ARS 27-208 in compliance with the laws of the USDI, Bureau of Land Management, and the State of Arizona. The purpose of this collection is to facilitate processing of claims or applications. This form is covered by Privacy Act Notice #INTERIOR/LLM -32 and is subject to the routine uses stated in that notice. Privacy Act Notice #INTERIOR/LLM-32 is available at the BLM Arizona State Office. This form may be locally reproduced.

FORM APPROVED OMB NO. 1004-0114 Expires: December 31, 2006

MAINTENANCE FEE PAYMENT

BUREAU OF LAND MANAGEMENT 222 N CENTRAL AVENUE PHOENIX, AZ 85004 602-417-9200 www.az.blm.gov

Mining Claim Maintenance Fee Payment of \$125 per claim/site is due on or before September 1, $20 \underline{OU}$, in lieu of assessment work for the upcoming assessment year beginning September 1 of the year noted above.

B.L.M. RECEIVED
2004 AUG 18 12 2: 39
PHOENIX, ARIZONA Stamp
BLM Date St

| AMC NUMBER | CLAIM/SITE NAME | COUNTY RECORDER DATA | SEC | TWP | RNG |
|------------|-----------------|----------------------|-----|------------|-----------|
| 353 844 | Red Rooster | Maricopa | 21 | 7N | 3W |
| 1 | Catclaw #1 | Maricopa | 13 | 7 <i>N</i> | 3W |
| 354 047 | Catclew #2 | Marilola | 13 | 7N | 3w |
| 355 277 | Catalaw #3 | Marilopa | 24 | 7N | 3ω |
| 355 354 | Catclaw #4 | Mariloga | 13 | TN | 30 |
| 355 375 | Catclaw #5 | Maricopa | 24 | TN | 300 |
| 355 376 | Catolaw #6 | Mariappa | 24 | TN | 3W |
| 356 330 | Catclaw #1 | Mariloga | 24 | 70 | 3W |
| 358 409 | Havalina #1 | Marilopa | 22 | 7N | 3 W |
| 358 408 | Havalina#2 | Marilona | 22 | 7 N | 30 |

List additional claims on the reverse side of this form.

Check here if this is a change of address.

| CLAIMANT NAME: <u>Devler to Browk</u> |
|--|
| ADDRESS: 10502 Cherry Tree LN |
| CITY: SUN O LY STATE: 42 ZIP: 85373 |
| PHONE: 623-972-0057 |
| SIGNATURE Levely Brown |
| Claimant or agent must sign to record with the County. |

| No of Claims: | _// | x \$125 = | 1.375,00 |
|---------------------|--------|-----------|----------|
| Check No: <u>CC</u> | e cash | Init:: | Hul. |
| Receipt No: 9 | 31767 | | |
| FOR BLM USE O | NLY | | |
| | | | |

FORM APPROVED OMB NO. 1004-0114 Expires: December 31, 2006

| AMC NUMBER | CLAIM/SITE NAME | | COUNTY F | ECORDER | SEC | TWP | RNG |
|------------------------|--|--------------------|----------|-----------|-------------|---------------------------------------|-------------|
| 355276 | Brass R. | 'ug | Maricop | 14 | 21 | 7 N | 3W |
| | | | | | | | |
| | | | | | | | |
| | | | | | | | |
| · | | | | <u></u> | | | |
| | | | | | | | |
| | | | | | | | |
| identified on all inst | (August 30, 1994) re ruments to be recorde | d or filedAddress: | | | - - | | Shan be |
| City: | St | ate: | Zip: | [] Change | of address | 3 | |
| Name: | | Address: | | | | ··· | |
| City: | St | ate: | Zip: | [] Change | of address | \$ | |
| Name: | the transfer of the transfer o | Address: | | | | · · · · · · · · · · · · · · · · · · · | |
| City: | Si | ate: | Zip: | [] Change | of address | | |
| Name: | | Address: | | | | | |
| City: | Si | ate: | Zip: | [] Change | of address | 5 | |
| Name: | | Address: | | | | | |
| City: | , Si | :ate: | Zip: | [] Change | of address | 3 | |

PRIVACY ACT STATEMENT – This information is being collected pursuant to 30 U.S.C. 28, 43 CFR 3833.2, and ARS 27-208 in compliance with the laws of the USDI, Bureau of Land Management, and the State of Arizona. The purpose of this collection is to facilitate processing of claims or applications. This form is covered by Privacy Act Notice #INTERIOR/LLM -32 and is subject to the routine uses stated in that notice. Privacy Act Notice #INTERIOR/LLM-32 is available at the BLM Arizona State Office. This form may be locally reproduced.

FORM APPROVED OMB NO. 1004-0114 Expires: December 31, 2006

United States Department of the Interior Bureau of Land Management

BUSINESS & SUPPORT SVCS DIV 222 N CENTRAL AVE PHOENIX, AZ 85004 -2203 Phone: (602) 417-9200

| | Receipt | |
|-----|---------|--|
| No: | 931767 | |

Transaction #: 966034

Date of Transaction: 08/18/2004

CUSTOMER: BEVERLY BROWN

DAVID KINZENBAW 10502 CHERRY TREE LN SUN CITY,AZ 85373

| LINE# | QTY | DESCRIPTION | REMARKS | UNIT PRICE | TOTAL |
|-------|------|---|------------------|---------------|---------|
| 1 | 1.00 | LOCATABLE MINERALS / MINING CLAIMS-NOT NEW-UNADJUD,ONE AUTH NO. ONLY / MINING CLAIM MONEY RECEIVED (455) CASES: AMC266964/\$3500.00 | MAINT 2005/28 | - n/a - | 3500.00 |

| | | PAYMENT INFORMAT | ION | |
|-----|------------------------|--|----------------------|--|
| NOT | E: Items will appear o | on credit card statement as "Bureau | of Land Management". | |
| 1 | AMOUNT: | \$1,750.00 | POSTMARKED: | N/A |
| | TYPE: | CASH | RECEIVED: | 08/18/2004 |
| | NAME: | DAVID KINZENBAW BROWN, BEVERLY 10502 CHERRY TREE LN SUN CITY AZ 85373 | | |
| 2 | AMOUNT: | \$1,750.00 | POSTMARKED: | N/A |
| | TYPE: | CREDIT CARD | RECEIVED: | 08/18/2004 |
| | NAME: | DAVID KINZENBAW BROWN, BEVERLY 10502 CHERRY TREE LN SUN CITY AZ 85373 | | |
| | CARD NO: | XXXXXXXXXXXXX2786 | AUTH CODE: | 092097 |
| | NAME ON CARD: | BROWN/BEVERLY M | | |
| | EXPIRES: | 04/30/2005 | | |
| | SIGNATURE: | | | en de la provincia concentra de describa e como proba e deservo las perse del mercono con contra el meso de se |

| Mining Claim Mainter | 268020 nance Fee Payment of | AMC 27739 35384 35326 MAINTENANCE FEE f \$100 per claim or site is sment year beginning Sep | PAYMENT | September 1 | 3540 3540 3552 35535 1, 2003 | 7-7-7-7-7-7-7-7-7-7-7-7-7-7-7-7-7-7-7- |
|---|--|--|---------------------------|------------------|--|--|
| BUREAU OF LAND M ARIZONA STATE OF 222 NORTH CENTRA PHOENIX, AZ 85004 602-417-9200 www.az.blm.gov | FICE AL AVENUE | NO. OF CLAIMS: _ RECEIPT NO:: INIT: | R BLM USE ONLYX \$100 = | | <u>6</u> 00 | |
| BLM SERIAL NUMBERS 1. AMC 354 2. AMC 354 3. AMC 355 4. AMC 355 6. AMC 355 7. AMC 356 8. AMC 35/ 9. AMC 35/ | 1046 2047 277 2354 -375 330 675 676 | NAME OF CLAIMS/SITE | S COUNTY BOOK/DO OR FEE N | CKET & PAG |)E | |
| List additional claims | | | | | 700 | * |
| CLAIMANT'S NAME: ADDRESS: 4/40 CITY: 7/40 PHONE: 623- | David R. Liy Dal Liy STATE: 1 | KINZENDER 119 219: 85029 | | PREENIX, ARIZONA | M. AZ STATE OF 16E | RECIVE |
| Signature: To record with the Co agent must sign. 10502 Sum Ca | Cherry Tree ty, AZ 8537 | | BLM DATE STA | AMP | | |

ENTERED IN COMPUTER
8/14/2003 /254

| NAME: | ADDRESS: _ | ADDRESS: | | | | |
|-------|------------|----------|--|------|--|--|
| | STATE: | | · | | | |
| NAME: | ADDRESS: _ | | | | | |
| | STATE: | | | | | |
| NAME: | ADDRESS: | | | | | |
| | STATE: | | | | | |
| NAME: | ADDRESS: | | | · | | |
| | STATE: | | | | | |
| NAME: | ADDRESS: | | | | | |
| | STATE: | | · | | | |
| NAME: | ADDRESS: _ | | | | | |
| | STATE: | | | | | |
| NAME: | ADDRESS: | | · · · · · · · · · · · · · · · · · · · | | | |
| | STATE: | | The state of the s | | | |
| NAME: | ADDRESS: | | <u>and the second of the second </u> | - 1· | | |
| | STATE: | ZIP: | IS THIS A NEW ADDRESS | | | |
| | | | £ | | | |
| | | | FOR BLM USE ONLY | | | |
| | | DATE E | NTERED INTO COMPUTER: | | | |
| | | INITIAL | S:VERIFIED: | | | |
| | | 1 | | | | |

August 28, 2002

| BLM SERIAL NUMBERS | N OF CLAIMS/SITES | COUNTY BOOK/DOCKET & PAC OR FEE NUMBER |
|-----------------------|-------------------|--|
| AMC 266 964 | DONKEY | |
| AMC 266 965 | DONKEY | |
| AMC 266 966 | Donkey | |
| AMC <u>268 020</u> | Donkay | |
| AMC 268-021 | DONKEY | |
| AMC 268 022 | DONKEY | |
| A MC 277 387 | DONKE 9 | |
| a mc <u>277388</u> | DONKEY | |
| AMC 354048 | DONKFY | |
| · AMC 354049 | DONKEE | |
| (, AMC <u>356328</u> | BUZZ ARD | |
| 2. AMC <u>356329</u> | BUZTARD | |
| 3. AMC 353844 | RED ROOSTER | |
| / AMC 353 269 | HO G | |
| 6. AMC <u>355276</u> | BRASS RING | |
| A MC | | |
| A MC | · · | |
| A MC | | 22 |
| | | |
| | | TIME STAMP . Z |
| FOR OFFICIAL USE O | NLY | |
| ENTERED INTO COM | alulas nul an | |

United States Department of the Interior Bureau of Land Management

BUSINESS & SUPPORT SVCS DIV 222 N CENTRAL AVE PHOENIX, AZ 85004 -2203 Phone: (602) 417-9200 Receipt

No:

722350

Transaction #: 751563

Date of Transaction: 08/01/2003

CUSTOMER: DAVID R KINZENBAW

4001 W DAHLIA PHOENIX,AZ 85029

| LINE # | QTY | DESCRIPTION | REMARKS | UNIT PRICE | TOTAL |
|-----------|------|--|--------------------|---------------|---------|
| 1 | 1.00 | LOCATABLE MINERALS / MINING CLAIMS-NOT NEW-UNADJUD,ONE AUTH NO. ONLY / MINING CLAIM MONEY RECEIVED (455) CASES: AMC354046/\$2500.00 | MAINT 2004 (25) | - n/a - | 2500.00 |

| | | PAYMENT INFORMATION | N |
|-------|----------------------|---|------------------------|
| NOTE: | Items will appear on | credit card statement as "Bureau | ı of Land Management". |
| 1 | AMOUNT: | \$1,300.00 | POSTMARKED: N/A |
| | TYPE: | CREDIT CARD | RECEIVED: 08/01/2003 |
| | NAME: | BROWN, BEVERLY 10502 CHERRY TREE LN SUN CITY AZ 85373 | |
| | CARD NO: | XXXXXXXXXXXX2786 | AUTH CODE: 001602 |
| | NAME ON CARD: | BROWN/BEVERLY M | , |
| | EXPIRES: | 04/30/2005 | |
| | SIGNATURE: | | |
| 2 | AMOUNT: | \$1,200.00 | POSTMARKED: N/A |
| | TYPE: | CHECK | RECEIVED: 08/01/2003 |
| | CHECK NO: | 2218 | |
| | NAME: | KINZENBAW, DAVID 4144 W DAHLIA PHOENIX AZ 85029 | |

REMARKS

This receipt was generated by the automated BLM Collections and Billing System and is a paper representation of a portion of the official electronic record contained therein.

| eceipt No527236 | | | LEAD FILE #'S |
|-------------------------|----------------------------|---------|---------------------------------|
| Trans No. <u>551381</u> | | * | 266964, 268020, 277387, |
| | | | 350492, 351675, 353269, 353844, |
| | | | 354646, 355276, 355354, 355375, |
| | | | 356177, 356328 |
| AMC Number | Code | Amouni | AMC Number Gode Amount |
| 266964-266966 | 482 | 300 | |
| 268020-268022 | | 300 | |
| 277387-271388 | | 200 | |
| 351675-351677 | | 300 | |
| 350492 | | 100 | |
| 353269 | | 100 | |
| 353844 | | 100 | |
| 354046-354049 | | 400 | |
| 355354 | | 100 | |
| 355 276 -355277 | | 200 | |
| 355375-355376 | | 200 | |
| 356177 | | 100 | |
| 356328-356330 | 11 | 300 | |
| | | | |
| | | | |
| | hoad harristings factorism | | |
| TOTAL: | | \$3,700 | TOTAL: |
| Date of Doc | - | | Date Entered: 11/14/02 as |
| Date of Rec't | | | Date Verified: |
| Amount Rec'd 2,700. | 00 | | Sent to Accts: |
| Amount Earned 2,700. | | | Date Earned: |
| 480 POL | | | NOTES: |
| 481 NOI | | x | |
| 482 MAINT 396 TRANS | | | |
| 635 AMEND | | | |

MAINTENANCE FEE PAYMENT

Mining Claim Maintenance Fee Payment of \$100 per claim or site is due on or before September 1, 2002, in lieu of assessment work for the upcoming assessment year beginning September 1 of the year noted above.

BUREAU OF LAND MANAGEMENT ARIZONA STATE OFFICE

| PHOENIX, AZ 85004 602-417-9200 | NO. OF CLAIMS: X \$100 = \$ 100. PRECEIPT NO.: CHECK NO.: |
|---|---|
| www.az.blm.gov | |
| The claims are situated in | County, Arizona. |
| BLM SERIAL NUMBERS | NAMES OF CLAIMS OR SITES |
| AMC THRU AMC | NAME: |
| | . PAGE OR FEE NO: |
| | NAME: |
| COUNTY BOOK/DOCKET | , PAGE OR FEE NO: |
| IF NOT CONSECU | TIVE NUMBERS LIST SEPARATELY BELOW |
| BLM SERIAL NAME OF CLAIM NUMBERS | S/SITES CO/BOOK DOCKET & PAGE OR FEE NUMBER |
| AMC 354046 CAT CA | LAW #1 |
| AMC 354047 CAT C | LACU #2 |
| | (1 A |
| AMC 355354 CAT | LAW HY |
| and additional claims on the reverse side of this for | m. |
| CLAIMANT'S NAME: Killy 12 Brown | |
| ADDRESS: 16502 Chiry to | STATE: \$\frac{1}{2} \zip:\frac{5\frac{5}{37}} |
| | |
| Check here if this is a change of address | |

PHOENIX, ARIZONA

2007 10L 23 P 2: 27

B.L.M. AZ STATE OFFICE

BLM DATE STAMP

ENTERED INTO COMPUTER

11/14/02 08

| BLM SERIAL NUMBERS | NAME OF CLAIMS | S/SITES | | CO/BOOK DOCKET & PAGE OR FEE NUME | |
|---|----------------------|---------------------------------------|---------------------|--|---------------------------------------|
| AMC 355375 | CAT CLI | n #5 | | | |
| AMC 355376 | CAT CL | AW #C | | | |
| AMC 356 330 | CATCH | AW #7 | | | |
| AMC 355 276 | BAASSI | | ×/ | | · · · · · · · · · · · · · · · · · · · |
| AMC 356 177 | BRASS | RING | 7/2 | | ····· |
| AMC 353 844 | RED | ROOSTER | | | |
| AMC 350492 | BEANE | <u> </u> | | | |
| AMC | | · · · · · · · · · · · · · · · · · · · | | | |
| AMC | | | | | |
| AMC | | | | | ···· |
| AMC | | · · · · · · · · · · · · · · · · · · · | | | |
| AMC | · | | | | · , |
| AMC | | | · | | |
| AMC | | | | | |
| AMC | | | | | |
| 43 CFR 3833.0-5(e) (August 3 identified on all instruments re | quired to be recorde | d or filed by the re | egulation, 43 CFR S | ubpart 3833. | |
| NAME: DAVID R KI | - | | | | |
| CITY: PHX Downt R. | | | 85029 ISTI | HIS A NEW ADDRESS | |
| NAME: | | ADDRESS: _ | | ,,,,,,,,,,,,,,,,,,,,,,,,,,,,,,,,,,,,,, | |
| CITY: | STATE: | ZIP: | IS TI | HIS A NEW ADDRESS | |
| NAME: | | ADDRESS: _ | | | |
| CITY: | | | | | |
| NAME: | | ADDRESS: | | | |
| CITY: | STATE: | ZIP: | IS T | HIS A NEW ADDRESS | |
| Signature Kill 12 | Brown | | | | |
| To record with the County, on agent must sign. | | | | FOR BLM USE ONLY | |
| | | | | ERED INTO COMPUTER: VERIFIED: | |

MAINTENANCE FEE PAYMENT

Mining Claim Maintenance Fee Payment of \$100 per claim or site is due on or before September 1, 2002, in lieu of assessment work for the upcoming assessment year beginning September 1 of the year noted above.

BUREAU OF LAND MANAGEMENT ARIZONA STATE OFFICE 222 NORTH CENTRAL AVENUE PHOENIX, AZ 85004 602-417-9200 www.az.blm.gov

| The claims are situated in_ | TAVAPIA | County, Arizona. | | |
|-------------------------------|----------------------------|------------------|-----------------------------------|------------|
| BLM SERIAL NUMBERS | | NAMES OF CLAIM | S OR SITES | |
| AMC THE | RU AMC | NAME: | | |
| COUNTY BOOK/DOCKET _ | , | PAGE OR FEE NO: | | |
| AMC THE | | | | |
| COUNTY BOOK/DOCKET | | | | |
| | IF NOT CONSECUTIVE | NUMBERS LIST SEF | PARATELY BELOW | |
| BLM SERIAL NUMBERS | NAME OF CLAIMS/SI | TES | CO/BOOK DOCKET PAGE OR FEE NUM | |
| AMC 353269 | HOG | | - | |
| AMC 351675 | | #-/ | | |
| AMC 351 676 | SELECT | # 2 | | |
| AMC 35/677 | SELECT | # ? | | |
| List additional claims on the | reverse side of this form. | | | |
| CLAIMANT'S NAME: | 16 R 13200 | | | |
| ADDRESS: 16502 | ChERRY TRIS | En CITY: Sun | C上、STATE: A 2 | ZIP: 85373 |
| PHONE: <u>623 972</u> | 0057 | | | |
| Check here if this is | a change of address | | | • |
| | | | ANOZIAA .XIN | PH0E |

8/15/02 MH

2007 10L 23 P 2: 27

B.L.M. AZ STATE OFFICE

BLM DATE STAMP

| BLM SERIAL NUMBERS | IN E OF CLAIMS/S | SITES | | CO/BOOK DOCKET PAGE OR FEE NUM | |
|---|-------------------------|------------------------|---------------|-----------------------------------|-------------|
| AMC 356328 | BUZZAR | 0 #/ | | | |
| AMC 356 329 | BUZZAR | (1) 7/2 | | | |
| AMC 266 964 | DONKE | y # 1 | | | |
| AMC 266 965 | DONKE | v #2 | | | |
| AMC 266 766 | DONKE | y #3 | | | |
| AMC 268020 | DONKES | 1744 | · | | |
| AMC <u>268 021</u> | DONKE | v #5 | | | |
| AMC 268022 | DONKE | y # 6 | | | |
| AMC 277387 | DONKE | x #7 | | | |
| AMC 277388 | DONKE | 4 #8 | | | |
| AMC 354 048 | DONKE | 4 4 9 | | | |
| AMC 554649 | DONKES | +10 | · | | |
| AMC 354049 | | | | | |
| AMC | | | | | |
| AMC | | | | | |
| 43 CFR 3833.0-5(e) (August 30 identified on all instruments req | quired to be recorded o | r filed by the regulat | ion, 43 CFR S | ubpart 3833. | |
| NAME: DAVID R | KINZENBAN | ADDRESS: | 1144 W | V. DAHLIA | DR |
| ~ ' / - | STATE: A2 | | 25 ISTI | HIS A NEW ADDRESS | |
| NAME: | | ADDRESS: | | | |
| CITY: | STATE: | ZIP: | IS TI | HIS A NEW ADDRESS | |
| NAME: | | _ ADDRESS: | | | <u> </u> |
| CITY: | STATE: | ZIP: | IS TI | HIS A NEW ADDRESS | |
| NAME: | | _ ADDRESS: | | *** | |
| CITY: | STATE: | ZIP: | IS TI | HIS A NEW ADDRESS | |
| Signature: Killy R | Roman | | | | |
| To record with the County, one agent must sign. | | | | FOR BLM USE ONLY | |
| - | | | | ERED INTO COMPUTER: VERIFIED: | |

United States Department of the Interior **Bureau of Land Management**

BUSINESS & SUPPORT SVCS DIV 222 N CENTRAL AVE PHOENIX, AZ 85004 -2203 Phone: (602) 417-9200

| | Receipt | |
|-----|---------|--|
| | | |
| No: | 527236 | |
| | | |

Transaction #: 551381

Date of Transaction: 07/23/2002

CUSTOMER: KELLY R BROWN

10502 CHERRY TREE LN SUN CITY, AZ 85373

| LINE # | QTY | DESCRIPTION | REMARKS | UNIT PRIC | E TOTAL |
|--------|------|---|-----------------|-----------|------------|
| 1 | 1.00 | LOCATABLE MINERALS / MINING CLAIMS-NOT NEW-UNADJUD,ONE AUTH NO. ONLY / MINING CLAIM MONEY RECEIVED (455) CASES: AMC353269/\$2700.00 | MAINT 2003 (27) | - n/a - | 2700.00 |
| | | | TOTAL | | \$2,700.00 |

| | | PAYMENT INFORMATION | |
|---------------|------------------------------|---|----------------------|
| NOTE: Items v | will appear on credit card s | statement as "Bureau of Land Management" | |
| 1 | AMOUNT: | \$2,025.00 | POSTMARKED; N/A |
| | TYPE: | CREDIT CARD | RECEIVED: 07/23/2002 |
| | NAME: | BROWN, KELLY R 10502 CHERRY TREE LN SUN CITY AZ 85373 | |
| | CARD NO: | XXXXXXXXXXXX2786 | AUTH CODE: 023003 |
| | NAME ON CARD: | BROWN/KELLY R | |
| | EXPIRES: | 04/30/2005 | |
| | SIGNATURE: | | |
| 2 | - AMOUNT: | \$675.00 | POSTMARKED: N/A |
| | TYPE: | CREDIT CARD | RECEIVED: 07/23/2002 |
| | NAME: | BROWN, KELLY R 10502 CHERRY TREE LN SUN CITY AZ 85373 | |
| | CARD NO: | XXXXXXXXXXXX6616 | AUTH CODE: 677669 |
| | NAME ON CARD: | KINZENBAW/ DAVID | |
| | EXPIRES: | 09/30/2003 | |
| | SIGNATURE: | | |

| R | EMARKS |
|---|--|
| | |
| | and the state of t |

This receipt was generated by the automated BLM Collections and Billing System and is a paper representation of a portion of the official electronic record contained therein.

NOTICE!!

These documents have been scanned!

Do not place un-scanned documents beneath this notice!

Do not remove this notice from this file!

GPO Jacket No. 560-102 Print Order 61540 Rise Business Services, LLC Job=AZ15 7/1/2019



Box Number = AZ15136



Claim Begin-End: AMC355354-AMC355354

5 Miscellaneous



NO DOCUMENTS FOUND

NO DOCUMENTS FOUND NO DOCUMENTS FOUND

NOTICE!!

These documents have been scanned! Do not place un-scanned documents beneath this notice! Do not remove this notice from this file!

> GPO Jacket No. 560-102 Print Order 61540 Rise Business Services, LLC Job=AZ15 7/1/2019



Box Number = AZ15136



Claim Begin-End: AMC355354-AMC355354

6 Location Notices-Amendments and Supporting Documents

AZ-1274-4 (June 1987)

DEPARTMENT OF THE INTERIOR BUREAU OF LAND MANAGEMENT ARIZONA STATE OFFICE

EXAMINATION OF CASE FILE

A SEPARATE FORM MUST BE COMPLETED FOR EACH LEAD SERIAL NUMBER:

| SERIAL NUMBER | TYPE OF CASE | | | | | |
|--|--------------|--|--|--|--|--|
| 355354 | MINING CLAIM | | | | | |
| HAVE READ AND UNDERSTOOD THE WARNINGS RELATIVE TO TITLE 18 U.S.C. 1001 AND 2071 PRINTED ON THIS FORM AND REQUEST TO EXAMINE THE CASE RECORD BEARING THE ABOVE SERIAL NUMBER OR NAME. I AGREE NOT TO REMOVE OR ALTER THE CONTENTS OF THIS FILE IN ANY MANNER WHATSOEVER AND NOT TO REMOVE THE FILE FROM THE ROOM DESIGNATED FOR PUBLIC EXAMINATION OF SUCH RECORDS. | | | | | | |
| NAME: DAVID R KENZEMBER | DATE: 1/5/02 | | | | | |
| ADDRESS: 4144 W. DAHLIA | | | | | | |
| (PLEASE PRINT INCLUDING ZIP CODE) | | | | | | |

- WARNING -

Title 18 U.S. Code 1001. Statements or entries generally

Whoever, in any manner within the jurisdiction of any department or agency of the United States knowingly and willfully falsifies, conceals or covers up by any trick, scheme, or a device a material fact, or makes any false, fictitious or fraudulent statements or representations, or makes or uses any false writing or document knowing the same to contain any false, fictitious or fraudulent statement or entry, shall be fined not more than \$10,000 or imprisoned not more than five years, or both.

- Warning -

Title 18 U.S. Code 2071. Concealment, removal or mutilation generally

Whoever, willfully and unlawfully conceals, removes, mutilates, obilerates, or destroys, or attempts to do so, or, with intent to do so takes and carries away any record, proceeding, map book, paper, document, or other thing, filed or deposited with any clerk or officer of any court of the United States, or in any public office, or with any judicial or public officer of the United States, shall be fined not more than \$2,000 or imprisoned not more than three years.

DEPARTMENT OF THE INTERIO **JUREAU OF LAND MANAGEMENT** MINING CLAIMS

(LIVE) Serial Register Page

RunDate/Time: 04/02/01 10:45 AM

Page 1 of 1

01 05-10-1872;017STAT0091;30USC26,28,34 Case Type 384101: LODE CLAIM

Claim Name: CAT CLAW #4

Commodity : Case Disposition: ACTIVE

Serial Number AMC355354

| Name & Address | | | | | Int Rel | % Interest |
|--------------------|----------|----------------------|--------------------|----------|--------------|------------|
| BROWN KELLY R | 1 | .0502 CHERRY TREE LN | SUN CITY, AZ 85373 | | CLAIMANT | 0.000000 |
| KINZENBAW DAVID R | 4 | 1001 W DAHLIA | PHOENIX, AZ 85029 | | CLAIMANT | 0.000000 |
| Mer Twp Rng Sec | Quadrant | District/Re | source | County | | 1 |
| 14 0070N 0030W 013 | SE | PHOENIX FIE | LD OFFICE | YAVAPAI | Don | lula 101 |
| 14 0070N 0030W 013 | SE | PHOENIX FIE | LD OFFICE | MARICOPA | , , | 414101 |
| 14 0070N 0030W 024 | NE | PHOENIX FIE | LD OFFICE | MARICOPA | | |
| Act Date Code Ac | tion | Acti | on Remarks | Re | ceipt Number | r |

| Act Date | Code | Action | Action Remarks | Receipt Number |
|-------------|------|-------------------------------|----------------|----------------|
| 02/28/2001 | 403 | LOCATION DATE | | |
| 03/29/2001 | 395 | RECORDATION NOTICE RECD | | |
| 03/29/2001 | 484 | LOCATION YEAR/MAINTENANCE FEE | 2001 | 282000 |
| 03/30/2001 | 669 | LAND STATUS CHECKED | | |
| 03/29/2001 | 501 | ACCT ADV IN LEAD FILE | AMC355354; | |
| | | | | |
| Line Nr Rem | arks | | | |

MINING CLAIM STATUS REPORT

Status Checked By:
MTP Checked By:
GEO Checked By:
Preadjudication By:
Final Adjudication By: Final Adjudication By:

Status Cash Scan

| LEAD SERIAL NO. AMC 355354 | THROUGH | AMC | | |
|--|---------------|--|--|------|
| MILL SITE @\$100 = TUNNEL SITE ASSOCIATION PLACER | \$ 135.26 | Claim Maint TOTAL FEE Copy Fees Overage D TOTAL RE | enance Fee ES Shortage □ CEIVED | Dm s |
| OVER-THE-COUNTER: MAIL: | Timely Filed: | YES D | NO 🗆 | |
| LEGAL DESCRIPTION: T_N R_SW s_24 T_R s | T T | R R | S S S | |
| 1 K | | K | _ 5 | |
| GENERAL JURISDICTION: BLM DO NATIONA | AL FOREST 🗆 | Nam | io | - |
| SPLIT ESTATE LAND: SX D PX D SRHE D | OTHER 🗆 | | IA | |
| WILDERNESS AREA (WA): | A | | | |
| | | Spec | city | |
| CLAIMS SUBJECT TO PL 359: YES | | | | |
| PROPER NOTICE FILED IF LOCATING ON SRHI | E: YES 🗆 | NO 🗆 | | |
| COMMENTS: | | | | |
| | | | | |
| | | | | |
| | | | | |
| | | | 1 | |
| | | | | |
| STATUS: PARTIALLY VOID VOID | | | | |
| | | | | |
| PRIVATE MINERALS WITHDRAWN O | THER | | | |
| COMMENTS: | | | • | |
| | | | | |
| . * | | | | |
| | | | .4 | |
| | | | | |
| | | | | |
| | | | | |
| | | | | |
| | | | | |
| | | | | |
| | | | | |

DAVID KINZENBAW 1001 W. BAHLIA AHX. AZ, 85029 ALGOR 692-7796

NOTICE OF LOCATION

LODE CLAIM

RECEIVED , AT STATE OFFICE

| | • | | | |
|--------------------------------|-----------------------|---|---------------------------------|------------------|
| NOTICE IS HEREBY G | IVEN that the | CATCL | ACC SCUI HAP | 29 D. Mining |
| Claim was located by | AULD KAN | ZENBAW | | · |
| on this 28 day of | <i>=EB</i> | 19 for mining | g purposes. Sai | d claim is 1,500 |
| feet in length along this veir | | | | |
| on each side of the center of | | | | |
| course of this claim is 76 | 74h 5007 | and is situated i | n the Ref | DICACHE |
| | Mining District, | mick | County | Arizone shout |
| TIT19 CLANTON TO. | (n) 1 2 | TO ENGT | 5/6 | - 24 |
| • | | *** | | 7 7. |
| | , | <u></u> | . 6 | 342 |
| This claim runs from the dis- | covery monument, | or stake, on which | this notice is po | sted 750 |
| feet in a 10RTh | | direction to the | TICAL | 4 |
| center end monument, or stak | ce. and 750 fee | otin a SOUTH | | Br., at |
| from the aforesaid location m | anument or stoke | to the 500% | 7 | direction |
| | | | | |
| stake, and is also marked by | | | | |
| each side of and 300 feet from | the center end m | onuments, or stakes | , making the cl | aim in the form |
| of a parallelogram. | | | | |
| Witnesses: Killy 13 Bruce | | 1)4070 /2 1601 (6 10502 (4) 5071 (1) | 1. DA1741 GRUUS VB +11176 | Locators. |
| | | | / 5/2/ | |
| TATE OF ARIZONA,) ss | : | | | · · |
| I, DAULD KINZ | | - | | |
| erely certify that I am a loc | catory of the aforese | id mining claim ar | nd that the loca | ation work was |
| erformed hereon within nine | Cydlys from the c | late of location to | the full amou | ant and in the |
| nanner regulred 🗗 law . 🛒 | | | | |
| WITNESS mir hand and | seal this de | .y of | ********* | 19 |
| | . 1 | | 11 | , |

| | ONE | MHLE | | | | |
|---------|----------------|--|-----|---------------------------------------|-------------|---|
| | | #4 | # 7 | # 1 | | |
| | | with an annual fine of the control o | | | | |
| ONËMILE | 9 | <i>/</i> | #3 | · · · · · · · · · · · · · · · · · · · | | 640 ACRES |
| | | | | | | ES |
| | | | | | 2601 NAR 29 | Maria Maria Maria Maria Maria |
| ion _ | 24 Range 3 W 7 | ownship | 7N | RIZONA | U | J G&SRB&M |

RUN TIME: 06:42 AM

DEPARTMENT OF INTERIOR BUREAU OF LAND MANAGEMENT

RUN DATE: 04/02/2001

Page 1 of 1

Input Parameters for Geographic Report with Land

System Id = CR

Admin State = AZ

Geo State =

Casetype begins with

Case Disp Txt =

Mer Twp Rng =

Mtrs = 14 0070N 0030W 013

Commodity =

Pending Org =

Total Rows Returned:

6

RUN TIME: 06:42 AM

Adm State: AZ

UNITED STATES DEPARTMENT OF INTERIOR **BUREAU OF LAND MANAGEMENT GEOGRAPHIC REPORT WITH LAND**

Sorted by Meridian Township Range

RUN DATE:

04/02/2001 Page 1 of 2

Serial Number:

015036 AZA

Total Case Acres:

7,343.026

Casetype

Case Disp

14 0070N

Sect 0030W

Sur Typ Sur Num Suff

Subdivision

Act Pend

311111 CLOSED

ALIQ 013

LOTS

NENE, NWNW, S2N2, S2;

1,2;

Serial Number:

AZA 025695

Total Case Acres:

1.000

Casetype

Case Disp

14 0070N

Sect 0030W

Sur Typ Sur Num Suff

Subdivision

Act Pend

380913 **AUTHORIZED**

013

FF

FF

FF

1 PART:

Serial Number:

AZA 025724

Total Case Acres:

1.000

Casetype 380913

Case Disp **AUTHORIZED** 0070N

14

0030W

Sect 013

013

Sur Typ Sur Num Suff

Subdivision

PART;

Act Pend

Serial Number:

AZA 025974

Total Case Acres:

1.000

<u>Casetype</u> **Case Disp**

AUTHORIZED

14 0070N

Sect 0030W

Sur Typ Sur Num Suff

Subdivision

PART:

Act Pend

Serial Number:

380913

380913

AZA 028092

Total Case Acres:

1.000

Casetype **Case Disp**

AUTHORIZED

14

0070N

Sect 0030W

013

Sur Typ Sur Num Suff FF 1

Subdivision Act Pend PORTION OF N2:

RUN TIME: 06:42 AM

Adm State: AZ

UNITED STATES DEPARTMENT OF INTERIOR
BUREAU OF LAND MANAGEMENT
GEOGRAPHIC REPORT WITH LAND
Sorted by Meridian Township Range

RUN DATE:

04/02/2001 Page 2 of 2 RUN TIME: 02:06 PM

DEPARTMENT OF INTERIOR BUREAU OF LAND MANAGEMENT

RUN DATE: 03/29/2001

Page 1 of 1

Input Parameters for Geographic Report with Land

System Id = CR

Admin State = AZ

Geo State =

Casetype begins with

Case Disp Txt = AUTHORIZED, CANCELLED, CLOSED, EXPIRED, No M

Mer Twp Rng =

Mtrs = 14 0070N 0030W 024

Commodity =

Pending Org =

Total Rows Returned:

13

NO WARRANTY IS MADE BY BLM FOR USE OF THE DATA FOR PURPOSES NOT INTENDED BY BLM RUN TIME: 02:07 PM

Adm State: AZ

UNITED STATES DEPARTMENT OF INTERIOR
BUREAU OF LAND MANAGEMENT
GEOGRAPHIC REPORT WITH LAND
Sorted by Serial Number

024

RUN DATE:

03/29/2001

Page 1 of 3

Serial Number: Total Case Acres: AZA 011317

16.610

Casatyna Casa D

<u>Casetype</u> <u>Case Disp</u>

14

0030W

Sect Sur Typ Sur Num Suff

ALIQ

<u>Subdivision</u>

SE;

Act Pend

286203

AUTHORIZED

AZA 015036

Total Case Acres:

Serial Number:

7,343.026

Casetype Case Disp

14 0070N

0070N

0030W

Sect Sur Typ Sur Num Suff

<u>Subdivision</u>

Act Pend

311111 CLOSED

024 ALIQ

N2,N2SW,SE;

Serial Number:

AZA 022729

Total Case Acres:

1.000

Casetype Case Disp

14 0070N 0030W

Sect Sur Typ Sur Num

ALIQ

Suff Subdivision

Act Pend

292803

PENDING

ALIQ

NENW; NENW;

Serial Number:

AZA 023676

Total Case Acres:

0.918

Casetype Case Disp

14 0070N 0030W

<u>Sect</u>

024

024

Sur Typ Sur Num Suff

<u>Subdivision</u>

SWNE:

Act Pend

292006 C

Serial Number:

CLOSED

AZA 024694

Total Case Acres:

1.000

Casetype Case Disp

14 0070N 0030W

Sect Sur Typ Sur Num Suff

Subdivision Act Pend

380913

AUTHORIZED

024 ALIQ

SE;

Serial Number:

AZA 025670

Total Case Acres:

1.000

Casetype Case Disp

14 007

0070N 0030W

,

Sect Sur Typ Sur Num Suff

<u>Subdivision</u>

Act Pend

RUN TIME: 02:07 PM

UNITED STATES DEPARTMENT OF INTERIOR **BUREAU OF LAND MANAGEMENT** GEOGRAPHIC REPORT WITH LAND **Sorted by Serial Number**

RUN DATE: 03/29/2001

Page 2 of 3

380913

Adm State: AZ

AUTHORIZED

ALIQ 024

E2;

Serial Number:

AZA 025695

Total Case Acres:

1.000

Casetype Case Disp

Suff **Subdivision** Sur Typ Sur Num 0070N 0030W Sect 14

380913 **AUTHORIZED** 024 FF PART: 1

Serial Number:

AZA 028332

Total Case Acres:

1.000

Casetype Case Disp

Sur Typ Sur Num Suff Subdivision 14 0070N 0030W Sect

380913 **AUTHORIZED** 024 **ALIQ** **Act Pend**

Act Pend

Serial Number:

AZA 030286

Total Case Acres:

1.000

Casetype Case Disp

0030W 14 0070N

Subdivision Sur Typ Sur Num Suff Sect

Act Pend

Act Pend

380913 PENDING

024 **ALIQ**

ALIQ

NE;

Subdivision

Υ

Serial Number:

AZA 030469

Total Case Acres:

1.000

Case Disp Casetype

0070N 0030W 14

Sur Typ Sur Num Suff Sect

NW;

SE;

380913 PENDING

Serial Number:

AZA 031445

Total Case Acres:

1.000

Casetype Case Disp

Sect 0030W 14 0070N

Sur Typ Sur Num Suff **Subdivision** **Act Pend**

380913

AUTHORIZED

ALIQ 024

024

NE:

Serial Number:

AZPHX 0083587

Total Case Acres:

13.800

RUN TIME: 02:07 PM

Adm State: AZ

UNITED STATES DEPARTMENT OF INTERIOR BUREAU OF LAND MANAGEMENT GEOGRAPHIC REPORT WITH LAND Sorted by Serial Number

RUN DATE:

03/29/2001

Page 3 of 3

Sur Typ Sur Num Suff **Subdivision** Casetype **Case Disp** 14 0070N 0030W <u>Sect</u> **Act Pend**

AUTHORIZED ALIQ 285003 024 S2NE,NWSE,N2SW;

TOWNSHIP 7 NORTH RANGE 3 WEST OF THE GILA AND SALT RIVER MERIDIAN, ARIZONA

